

Regional Mobility Grant

Public Transportation Division

2013 Fourth Quarter Report



Regional Mobility Grant



Contact:

Washington State Department of Transportation Public Transportation Division Regional Mobility Grant Program Mark Eldridge, Manager 310 Maple Park Avenue, PO BOX 47387 Olympia, WA 98504-7387 (360) 705-7273 eldridm@wsdot.wa.gov

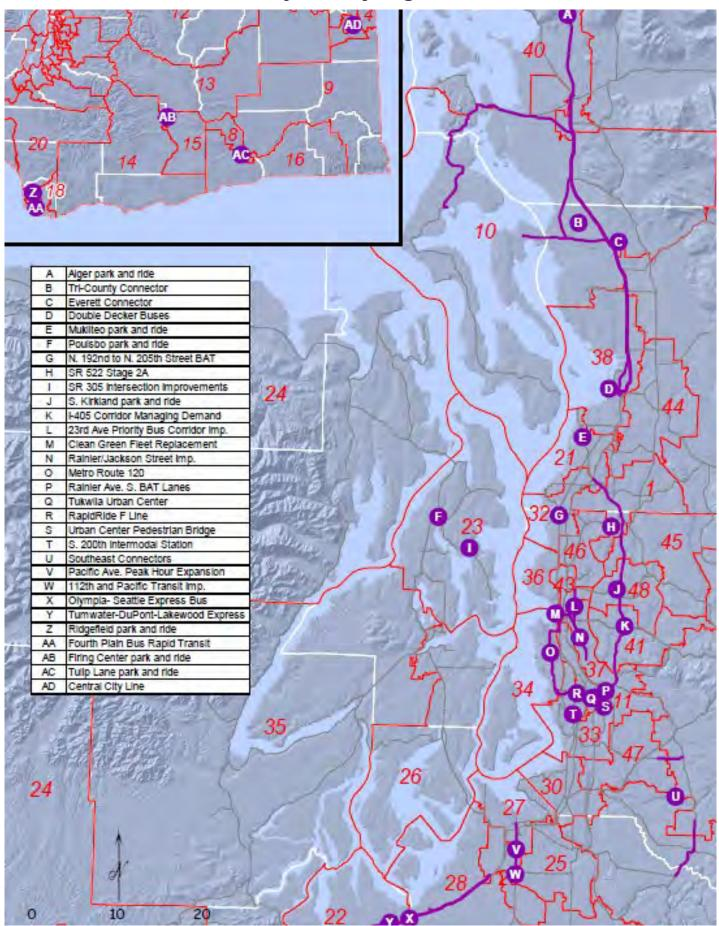
Americans with Disabilities Act (ADA) Information

Materials can be made available in an alternate format by emailing the WSDOT Diversity/ADA Compliance Team at wsdotada@wsdot.wa.gov or by calling toll free, 855-362-4ADA (4232). Persons who are deaf or hard of hearing may make a request by calling the Washington State Relay at 711.

Title VI Notice to Public

It is the Washington State Department of Transportation's (WSDOT) policy to assure that no person shall, on the grounds of race, color, national origin or sex, as provided by Title VI of the Civil Rights Act of 1964, be excluded from participation in, be denied the benefits of, or be otherwise discriminated against under any of its federally funded programs and activities. Any person, who believes his /her Title VI protection has been violated, may file a complaint with WSDOT's Office of Equal Opportunity (OEO). For Title VI complaint forms and advice, please contact OEO's Title VI Coordinator at (360) 705-7082 or (509) 324-6018.

2013-2015 Biennium Projects by legislative districts



Regional Mobility Grant

Program goals

The Regional Mobility Grant program delivers mobility projects that are cost-effective, reduce travel delay for people and goods, improve connectivity between counties and regional population centers, and are consistent with local and regional transportation and land use plans. Capital-construction, equipment-acquisition and operating projects are eligible. Projects are competitively evaluated and a ranked list is submitted to the Legislature for appropriation. The program is funded through the Multimodal Transportation Account.

Regional Mobility supports Moving Washington

Operate Efficiently – The grant funds projects that maximize the efficient use of existing highway infrastructure by reducing vehicle trips and vehicle miles traveled. These projects improve transit reliability and reduce operating costs. The grant funds a variety of projects including new or extended transit service, traffic-signal synchronization, transit queue jumps, transit-signal prioritization, and the purchase of energy efficient buses.

Manage Demand – The grant funds projects that provide higher-occupancy modes of transportation through new or extended transit routes or increased service frequency.

Add Capacity Strategically – The grant provides funding to projects that add highway capacity by reducing congestion. The grant funds capital-construction projects such as business and transit lanes, bus rapid transit, HOV lanes, transit centers, new or expanded park and ride lots, and new or increased transit service.

The program offers a platform for the state to work with local governments to develop and implement solutions that benefit the entire transportation system.

Maintain and Keep Safe — Maintenance costs are considered in the design phase of a project by selecting materials and finishes for their durability and long service life.

Safety is the first consideration in the design of a project. Safety improvements include pedestrian scale lighting, new or widened sidewalks, bus bulbs, and security cameras. Other improvements increase safety for vehicles and buses by constructing transit queue jumps, bus pull-outs, and business and transit lanes.



Greenhouse gas reduction plan, Washington state

The Regional Mobility Grant program helps the state reach its goals of reducing greenhouse gases (GHG) and vehicle miles traveled (VMT) with every new project funded by the Legislature. All projects funded by the grant reduce GHG and VMT. Completed projects and those still under construction will reduce an estimated 327 million VMT and 143 thousand metric tons of Carbon Dioxide (CO₂) annually.

Program news

- One project was completed in the last quarter, and the new 13-15 projects are underway.
- Project inspections are taking place to verify the projects are moving forward.
- Program staff are meeting with new grantees to answer questions and offer technical assistance.
- All amendments or new agreements have been returned except one.
- The new operating projects are providing service now.

Summary of benefits for the 46 completed projects from 2006 through December 31, 2013

Each project has performance measures, although not all projects are represented in each of the performance measures listed below.

Project results

- Sixteen park and ride lots constructed or expanded.
- More than 5,250 new park and ride parking stalls built.
- Eight new or expanded transit centers.
- Nine HOV, business-access and transit-lane projects.
- Eleven equipment and/or expanded transit service projects.
- Seven transit signal prioritization projects.
- 1.2 miles of railroad track.
- Forty-two new buses purchased.

Performance measures

- An estimated annual reduction of 252 million miles of VMT.
- An estimated annual reduction of 13 million vehicle trips.
- An estimated annual reduction of 110,000 metric tons of CO₂.
- Two projects saving an estimated 75,000 hours annually in travel delays.

Projected benefits from the 28 projects underway

Project types

- Eight park and ride lots under construction or expanded with 2,000 new parking stalls.
- Four HOV, business-access and transit-lane projects.
- Two new or expanded transit centers.
- Seven new or extended bus routes.
- Two procurement projects for 24 new buses.
- One transit oriented development project.
- One transportation demand management project.
- Six projects improving speed and reliability through transit signal prioritization.

Performance measures

- An estimated annual reduction of 75 million miles of vehicle miles traveled.
- An estimated annual reduction of 7 million vehicle trips.
- An estimated annual reduction of 33 metric tons of CO₂.

Projects by biennium

In 2006, the Washington State Legislature adopted a list of 14 projects:

- Thirteen projects are complete. (GCA 4928, 4929, 4930, 4931, 4932, 4936, 4938, T4940AA/AB, 4939, 4944, 6106, 6107, 6109)
- One project was cancelled.

In 2007, the Legislature adopted a list of 16 new projects:

- Thirteen projects are complete. (GCA T4940aa/ab, 5257, 5260, 5262, 5402,6110, 6112, 6113, 6114, 6115, 6116, 6117, 6118)
- Three projects were cancelled.

In 2009, the Legislature adopted a list of 14 new projects:

- Thirteen projects are complete. (GCA 6119, 6120, 6121, 6122, 6123, 6124, 6125, 6126, 6127, 6128, 6129, 6130, 6131)
- One project was cancelled.

In 2010, the Legislature appropriated \$10,596,768 to fund three contingency-list projects: (ESSB 6381SL).

- City of Seattle, Rainier /Jackson Transit Priority Corridor Improvements is underway. (GCA 6507)
- City of Bothell, SR 522 West City Limits to NE 180th Stage 2A is underway. (GCA 6509)
- Sound Transit, Sound Transit Express Bus Expansion is complete. (GCA 6508)

Projects funded with existing program resources and new appropriations:

- King County Metro, Southeast King County Connectors project is underway. (GCA 6395/6)
- King County Metro, Route 120 project is underway. (GCA 6648)

In 2011, the Legislature adopted a list of 11 new projects, and another was funded from the contingency list:

- Five projects are complete. (GCA 6755, 6756, 6759, 6762, 6763, 6765)
- Seven projects are underway. (GCA 6757, 6758, 6760, 6761, 6764, 6877)

In 2013, the Legislature adopted a list of 17 new projects, and another one was funded from the contingency list:

• Eighteen projects are underway. (GCB 1499, 1500, 1501, 1502, 1503, 1504, 1505, 1506, 1507, 1508, 1509, 1510, 1511, 1512, 1513, 1514, 1515, 1516, 1517, 1518, 1701)



Completed projects for the period 2006 through December 31, 2014

Biennium Cycle	Lead Agency Project Title	State Funded Amount	Total Project Cost
	Ben Franklin Transit (GCA 4936)		
05-07	Columbia Park Trail Park and Ride Lot Expansion	\$300,000	\$942,936
05-07	City of Federal Way (GCA 4928)	* * * * * * * * * *	* 40.757.000
	Pac Hwy So HOV Lanes Phase III, South 284th St. to Dash Point Rd	\$1,214,000	\$18,757,000
	City of Lakewood (GCA 4929)	#0.700.000	# 40,000,000
05-07	Lakewood Commuter Rail Station	\$2,700,000	\$42,360,000
05.07	City of West Richland (GCA 4930)	¢424.400	¢164.000
05-07	West Richland Transit Center Park and Ride Expansion	\$134,100	\$164,000
05-07	Clark County and C-Tran (GCA 4931)	\$600,000	\$13,200,000
03-07	99th Street Park and Ride Implementation	\$000,000	\$13,200,000
05-07	Community Transit (GCA 4944)	\$2,912,000	\$4,160,000
03-07	I-5 Commuter Bus Expansion Project	Ψ2,312,000	ψ+,100,000
05-07	Community Transit (GCA 4932)	\$1,740,262	\$17,529,000
00 07	Mountlake Terrace I-5 Commuter Parking (I-5 at 236th Street SW)	Ψ1,1 40,202	Ψ17,020,000
	King County Metro (GCA 4939)		
05-07	SeaTac Connector (Operations phase) The construction phase	\$750,000	\$3,457,000
	was canceled, so these numbers reflect the change in scope		
05-07	Intercity Transit (GCA 6106)	\$1,259,360	\$2,480,200
	Martin Way Park and Ride Lot Renovation and Expansion	. , ,	. , ,
05-07	Skagit Transit / Island Transit (GCA T4940AA & T4940AB)	\$1,970,000	\$2,740,000
	Everett Connector Service - Phase I and the purchase of 2 buses		
05-07	Skamania County (GCA 4938)	\$297,500	\$425,000
	Salmon Falls Park and Ride		
05-07	King County Metro (GCA 6109) North I-405 Transit Access Project - Brickyard Park and Ride	\$2,000,000	\$4,242,990
	King County Metro (GCA 6107)		
05-07	Seattle North CBD Transit Access Improvements, Stewart St/Olive Way &	\$1,800,000	\$2,120,000
05-07	Virginia/Fairview Corridors	Ψ1,000,000	Ψ2,120,000
	Community Transit (GCA 5257)		
07-09	Swift Bus Rapid Transit (BRT) Transit Stations	\$2,383,001	\$27,644,189
	C-Tran (GCA 5402)		_
07-09	I-5 Commuter Service Augmentation	\$590,000	\$759,000
	Link Transit (GCA 5262)	A 750 400	#
07-09	North Wenatchee Park and Ride	\$752,400	\$836,000
07.00	City of Kenmore (GCA 5260)	£4.000.000	COD 440 400
07-09	SR 522 Multi-Modal Corridor Project - Phase II	\$1,800,000	\$23,112,168
07-09	Skagit Transit / Island Transit (GCA T4940aa & T4940ab)	\$1,440,000	\$1,600,000
07-09	Commuter Express Connector Service to Everett Station Phase II	\$1,440,000	\$1,600,000
07-09	Kitsap Transit (GCA 6115)	\$2,400,000	\$6,936,865
07-09	Harper Park and Ride	\$2,400,000	φ0,930,003
07-09 07-09	Sound Transit (GCA 6110)	\$5,000,000	\$30,545,000
	Construct Mountlake Terrace Freeway Station	ψυ,υυυ,υυυ	Ψ30,343,000
	Everett Transit (GCA 6116)	\$1,989,823	\$2,235,756
	Swift Bus Rapid Transit - Northern Terminal at Everett Station	ψ1,000,020	Ψ2,200,700
07-09	City of Shoreline (GCA 6113)	\$2,500,000	\$42,804,000
J. 00	Aurora BAT 165-185	Ψ=,000,000	Ψ.Ξ,554,550
07-09	Sound Transit (GCA 6112)	\$3,700,000	\$4,200,000
	Expand Commuter Rail Parking Tacoma-Seattle Corridor	\$3,7 00,000	ψ1,200,000

Completed projects continued

07-09	City of Seattle (GCA 6118)	\$3,230,000	\$3,650,000
J. 00	Pike Pine / Westlake Hub Regional Transit Corridor Improvements	\$5,200,000	\$3,300,000
07-09 07-09	Skagit Transit (GCA 6117)	\$2,000,000	\$5,200,000
	Chuckanut Park and Ride	Ψ2,000,000	ψο,200,000
	King County Metro (GCA 6114)	\$2,300,000	\$2,750,000
	Pac Hwy So. Transit Speed and Reliability Improvements	4 =,000,000	4 =,: 00,000
	Sound Transit (GCA 6508)		
09-11	Sound Transit Express Bus Expansion - Snohomish to King County	\$4,496,768	\$8,348,109
	Service Improvement		
09-11	Skagit Transit (GCA 6126)	\$750,000	\$5,253,000
	South Mount Vernon Park and Ride	+,	+ - ,
09-11	Community Transit (GCA 6121)	\$2,880,000	\$19,204,000
	Double Decker Buses	. , ,	. , ,
09-11	C-Tran (GCA 6128)	\$578,496	\$784,996
	I-5 Express Commuter Service Augmentation (continuation)	. ,	, ,
09-11	Island Transit (GCA 6131)	\$1,624,000	\$2,030,000
	The Everett Connector	. , ,	. , ,
09-11	Clark County (GCA 6124)	\$3,400,000	\$8,700,000
	Salmon Creek Interchange Park-and-Ride and Traffic Signal Coordination	, , ,	. , ,
00.44	City of Federal Way (GCA 6130)	#4 000 000	#04.000.000
09-11	Pacific Highway South HOV Lanes Phase IV (South 312th Street to Dash	\$1,300,000	\$21,280,000
	Point Road)		
09-11	Pierce Transit (GCA 6127)	\$1,803,650	\$4,359,650
	Pacific Avenue Corridor Transit Signal Priority (TSP)	, , ,	
09-11	Everett Transit (GCA 6129)	\$3,630,000	\$4,537,000
	Evergreen Swift Stations and TSP		
09-11	Sound Transit (GCA 6122)	\$8,000,000	\$151,000,000
	Lakewood-Tacoma Commuter Rail (D to M Street Track and Signal)		
09-11	City of Shoreline (GCA 6123) Aurora BAT 185-192	\$1,000,000	\$9,221,000
	Intercity Transit (GCA 6125)		
09-11	Hawks Prairie Park and Ride Lot	\$3,526,892	\$8,207,095
09-11	Community Transit (GCA 6119)	\$5,000,000	\$20,822,900
	Swift Bus Rapid Transit Operations	, , ,	, ,
09-11	King County Metro (GCA 6120)	\$4,173,187	\$5,216,484
	Central Eastside Transit Service Improvements	\$ 1,11 3 ,131	ψο,= : ο, : ο :
11-13	SDOT (GCA 6762)	\$4,000,000	\$8,870,600
11-13	NW Market/45th St. Transit Priority	Ψ+,000,000	Ψ0,070,000
11-13	SDOT (GCA 6763)	\$1.250.000	\$2.925.622
11-13	King Street Station Restoration Project	\$1,250,000	\$2,825,632
44.40	City of Lakewood (GCA 6755)	#4 F00 000	#2.000.000
11-13	Lakewood Station Connection	\$1,500,000	\$3,800,000
44.5	King County Metro (GCA 6759)	A4 05 - 55 -	A- 3 3
11-13	South Kirkland Park and Ride	\$1,025,000	\$7,275,000
	Spokane Transit (GCA 6765)		
11-13	Plaza Improvements - Wall Street Reconfiguration	\$1,352,000	\$1,690,000
	City of Renton (GCA 6756)		
11-13	Rainier Ave. S. Bus Access Transit Lanes	\$1,500,000	\$42,980,000
	Completed Projects Combined Biennia Total	\$100,552,439	\$601 256 570
	Completed Frojects Combined Dienina Total	⊅100,332,439	\$601,256,570

Biennium Cycle	Agency Project Title	Total State funded Amount	Total Spent	Remaining State Funds
09-11	City of Seattle (GCA 6507) Rainier/Jackson Transit Priority Corridor Improvements Service Improvement	\$4,000,000	\$3,199,342	\$800,658
09-11	City of Bothell (GCA 6509) SR 522 West City Limits to NE 180th Stage 2 A	\$2,100,000	\$2,100,000	\$0
09-11	King County Metro (GCA 6648) Route 120 Transit Enhancements	\$2,233,000	\$1,854,700	\$378,300
09-11	King County Metro GCA 6396) Southeast King County connector Service Improvement	\$4,732,656	\$3,113,656	\$1,619,000
11-13	City of Shoreline (GCA 6757) N 192nd St to N 205th St BAT Lanes	\$6,357,839	\$3,961,839	\$2,396,000
11-13	City of Tukwila (GCA 6758) Tukwila Urban Center	\$4,748,860	\$570,860	\$4,178,000
11-13	Kitsap Transit (GCA 6760) Poulsbo SR 305/3 Park and Ride	\$1,900,000	\$200,000	\$1,700,000
11-13	Pierce Transit (GCA 6761) 112th and Pacific/SR 7 Transit Access Improvements	\$1,817,000	\$701,000	\$1,116,000
11-13	Skagit Transit (GCA 6877) Alger Park and ride	\$1,198,350	\$989,690	\$208,660
11-13	Sound Transit (GCA 6764) S 200th Intermodal Station and park and ride	\$5,213,789	\$3,600,000	\$1,614,000
13-15	Sound Transit (GCB 1499) Clean Green Fleet Replacement	\$5,000,000	\$0	\$5,000,000
13-15	City of Ridgefield (GCB 1500) City of Ridgefield park and ride	\$1,295,000	\$541,788	\$753,212
13-15	King County Metro (GCB 1501) I-405 Corridor Managing Demand	\$942,000	\$0	\$942,000
13-15	Community Transit (GCB 1502) Double Decker Buses	\$3,978,000	\$0	\$3,978,000
13-15	Intercity Transit (GCB 1503) Tumwater/DuPont/Lakewood Service	\$2,936,000	\$0	\$2,936,000
13-15	Intercity Transit (GCB 1504) Olympia-Seattle Express Bus Service	\$530,000	\$0	\$530,000
13-15	King County Metro (GCB 1505) RapidRide F Line Service	\$1,286,000	\$0	\$1,286,000
13-15	SDOT (GCB 1506) 23rd Avenue Transit Improvements	\$4,000,000	\$0	\$4,000,000
13-15	C-Tran (GCB 1507) Fourth Plain Bus Rapid Transit	\$3,000,000	\$0	\$3,000,000
13-15	Pierce Transit (GCB 1508) SR 7/Pacific Avenue Peak Hour Service Expansion	\$1,106,000	\$0	\$1,106,000

Projects underway continued


	-			
13-15	Skagit Transit (GCB 1509) Everett Connector	\$500,790	\$104,557	\$396,233
13-15	Island Transit (GCB 1510) Everett Connector	\$439,210	\$183,004	\$256,206
13-15	Ben Franklin Transit (GCB 1511) Tulip Lane park and ride	\$593,000	\$0	\$593,000
13-15	Yakima Transit (GCB 1512) Firing Center Park and Ride Lot Expansion	\$240,000	\$0	\$240,000
13-15	Spokane Transit (GCB 1513) Central City Line	\$500,000	\$0	\$500,000
13-15	Community Transit (GCB 1514) Mukilteo park and ride	\$1,000,000	\$0	\$1,000,000
13-15	Island Transit (GCB 1515) Tri-County Connector	\$1,613,200	\$336,083	\$1,277,117
13-15	Skagit Transit (GCB 1516) Tri-County Connector	\$322,641	\$47,396	\$275,245
13-15	Whatcom Transit (GCB 1517) Tri-County Connector	\$364,159	\$45,520	\$318,639
13-15	City of Tukwila (GCB 1518) Urban Center Pedestrian Bridge	\$4,600,000	\$0	\$4,600,000
13-15	Kitsap Transit (GCB 1701) SR 305 Interchange Improvements	\$2,326,000	\$0	\$2,326,000
	Totals	\$70,873,494	\$21,549,435	\$49,324,270

Regional Mobility 2013-2015 Budget

Fund Balance	\$0
Less In-progress and New Project Obligated Costs for the 2013-2015 Biennium	-\$49,948,000
Total Funding for the 2013-2015 Biennium	\$49,948,000
Appropriated funds for new 2013-2015 Biennium Projects	\$40,000,000
Reappropriated funds for In-Progress 2011-2013 Biennium Projects	\$9,948,000

Cancelled Projects

Biennium Cycle	Lead Agency Project Title
05-07	King County Metro (GCA 4946) Sea-Tac Airport Connector Service (Construction phase)
05-07	Pierce Transit Peninsula Park and Ride Project Phase I
07-09	City of Renton / City of Tukwila Tukwila Station
07-09	Pierce Transit Peninsula Park and Ride Project Phase II Median In-line Transit Station
07-09	Spokane Transit Mission and Greene Community Transit Center
09-11	Pierce Transit SR-7 Pacific Avenue Express Service



SKAGIT TRANSIT, ALGER PARK AND RIDE

Α

Legislative District: 40

Project Description: The project will construct a 45-stall, asphalt park and ride lot with lighting and security cameras. Skagit Transit prioritized public safety when choosing the preferred design of the facility, adding a sense of security in the use of the rural park and ride. GCA 6877



TRI-COUNTY CONNECTOR

В

Legislative Districts: 10, 39, 40, 42

Project Description:

- Island Transit Service Oak Harbor to Mount Vernon, 12 daily round trips M-F and 5 round trips Saturdays; Camano Island to Mount Vernon, 9 daily round trips M-F and 5 round trips Saturdays.
- Skagit Transit Service Mount Vernon to Bellingham, 4 daily round trips M-F and 2 round trips Saturdays.
- Whatcom Transit Service Bellingham to Mount Vernon, 4 daily round trips M-F and 2 round trips Saturdays. GCB 1515,1516,1517



EVERETT CONNECTOR

C

Legislative District: 10, 38, 39

Project Description:

- Island Transit Service Camano Island to Everett, 8 daily round trips M-F.
- Skagit Transit Service Burlington to Everett, 11 daily round trips M-F. GCB 1509.1510



COMMUNITY TRANSIT, DOUBLE DECKER BUSES

D

Legislative District: 38

Project Description: This project partially funds the purchase of 17 double-decker replacement buses. These buses will replace 60-foot articulated buses that have reached the end of their useful life. These buses provide up to 17 additional seats per bus each trip to expand capacity. GCB 1502



COMMUNITY TRANSIT, MUKILTEO PARK AND RIDE

Legislative District: 2

Project Description: Community Transit will design and construct a 200-stall park and ride lot in Mukilteo on the SR 525 corridor. The park and ride will serve commuters who use routes 417 and 880 to Seattle and the University of Washington. GCB 1514



Echo Lake

N 188TH ST

99

oreline

k and Ride

N 192ND ST

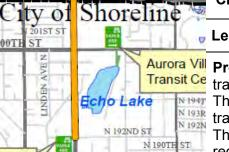
KITSAP TRANSIT, POULSBO PARK AND RIDE

F

E

Legislative District: 23

Project Description: This project constructs a park and ride in Poulsbo near the intersection of SR 3 and SR 305. This park and ride will serve the northern termini of the SR 305 corridor, the Bainbridge ferry terminal and the Olhave Master Plan development. It will also serve the Olympic College campus and the south Viking Way redevelopment **zone**. GCA 6760



N 186TH

CITY OF SHORELINE, N. 192ND TO N. 205TH STREET BAT

G

Legislative District: 32

Aurora Vill Project Description: This project includes business-access lanes, transit lanes, synchronized traffic signals, bus shelters and lighting. The project creates four general purpose lanes and two business and transit (BAT) lanes, increasing the safety and mobility of the corridor. These improvements will reduce accidents, increase transit use and reduce signal delay. This project supports King County Metro's RapidRide E Line to Shoreline, connects to downtown Seattle and links to Swift BRT, GCA 6757



CITY OF BOTHELL, SR 522 STAGE 2A

Н

Legislative Districts: 1

Project Description: This project extends the westbound transit lane in from 96th Ave. NE, widens the through lanes and includes a raised median. The transit-lane extension allows buses to bypass the gueues in the general-purpose lanes from the 96th Ave. NE signal and transitions transit traffic smoothly into the general-purpose lanes. This project will reduce transit travel times and leverages the corridor investments made in Kenmore for transit, GCA 6509

KITSAP TRANSIT, SR 305 INTERSECTION IMPROVEMENTS



Legislative District: 23

Project Description: This project is located at the Suquamish Way/ State Highway intersection near Port Madison Reservation. The project seeks to improve mobility by reducing delay for transit riders while maintaining safe operation of the highway, especially for pedestrians accessing the nearby park and ride. The project will address the needs of a moderately-sized park and ride and transit peak PM advantages for a ferry corridor. GCB 1701

CLLARANCE 8 - 0

KING CO. METRO, S. KIRKLAND PARK AND RIDE

J

ı

Legislative District: 48

Project Description: This project will provide new travel options across the SR 520 floating bridge. Local transit providers intend to increase service through the transit center and park and ride, including new destinations. Increased transit service will also require additional loading and layover zones. Adding 250 parking stalls and housing can increase ridership on the corridor by almost 10 percent during the morning commute peak. GCA 6759 Completed



KING CO. METRO, I-405 CORRIDOR MANAGING DEMAND

Κ

Legislative Districts: 1,11,37,41,45,48

Project Description: This project improves I-405 performance by more fully integrating the three components of Moving Washington. The project will bolster the third leg of Moving Washington – Manage Demand – by maximizing person-throughput on I-405 and demonstrating for WSDOT, Metro, local jurisdictions and other project partners how to institute a fully integrated Moving Washington framework. GCB 1501



SDOT, 23rd AVE. PRIORITY BUS CORRIDOR IMP.

L

Legislative Districts: 43

Project Description: This project for 23rd/24th Avenue improves transit speed and reliability, adds transit service on Metro Route 48 and improves waiting areas for transit riders and pedestrians. Real-time travel information kiosks will be installed at bus stops, and a marketing campaign will be implemented to increase awareness of transit improvements. GCB 1506

SOUND TRANSIT, CLEAN GREEN FLEET REPLACEMENT



Legislative District: Varies

Project Description: This project replaces seven, 40-foot conventional diesel buses at the end of their useful life with high-capacity, diesel/ hybrid buses, providing additional seating capacity (20+ seats per bus) on some ST express routes with the highest ridership in the region. These buses will be used on routes experiencing substantial ridership increases in the past year. GCB 1499



CITY OF SEATTLE, RAINIER/JACKSON STREET IMP.

Ν

Legislative District: 37

Project Description: This project adds queue jumps at key intersections, allowing buses a head start when the light turns green; builds sidewalk extension (bus bulbs); augments the improvements on Rainier Ave; and installs new traffic signals to improve the pedestrian environment. GCA 6507



KING CO. METRO, ROUTE 120

0

Legislative Districts: 11, 34, 37, 43

Project Description: This project will improve the speed and reliability of Route 120, a core route connecting Burien and White Center with downtown Seattle via Ambaum Blvd., Delridge Way the West Seattle Bridge and SR 99. GCA 6648



CITY OF RENTON, RAINIER AVE. S. BAT LANES

Р

Legislative District: 11

Project Description: This project will improve transit mobility, reliability and service by adding business-access and transit lanes. The project will also widen sidewalks, construct ADA ramps and add lighting. Bus shelters and consolidating driveways will improve overall traffic flow and safety. Access-management improvements and traffic signal upgrades will reduce accidents. The project improves access and mobility between Renton and connections to regional transportation facilities like I-405, SR 167, SR 900, SR 515 and the Tukwila Sounder Station.



CITY OF TUKWILA, TUKWILA URBAN CENTER

Legislative District: 11

Project Description: This project will solve existing safety problems by replacing the existing inadequate transit stops located at the intersection of Andover Park West and Baker Boulevard. The Tukwila Transit Center project eliminates transit inefficiencies. GCA 6758



KING COUNTY METRO, RAPIDRIDE F LINE

R

Q

Legislative District: Varies

Project Description: This project extends Metro's RapidRide F Line service from its current terminus the Renton Transit Center approximately two miles north to Boeing's Renton plant, The Landing shopping center and other nearby employers and housing. This RapidRide extension will help reduce congestion and improve mobility on local streets and state highways. GCB 1505

CITY OF TUKWILA, URBAN CENTER PEDESTRIAN BRIDGE

S

Legislative Districts: 11

Project Description: This project includes right of way acquisition and construction of a new pedestrian/bicycle bridge across the Green River, connecting the Tukwila urban center "core" (including the Tukwila Transit Center and an area planned for compact mixed uses, including residential, employment, shopping and entertainment) with the Sounder/Amtrak station and the surrounding neighborhood. GCB 1518



SOUND TRANSIT, S. 200TH INTERMODAL STATION

Т

Legislative District: 33

Project Description: This project will build the new South 200th Street Intermodal Station, which includes a park and ride lot with 700-1,100 stalls in SeaTac. GCA 6764

KING CO. METRO, SOUTHEAST CONNECTORS

U

Legislative District: 5, 31, 47



- Increases Route 164 to every 30 minutes during weekday.
- Extends Route 168 east from Covington to Maple Valley and increases service frequency to every 30 minutes during weekday
- Extends Route 149 to Enumclaw and increases service frequency to every 90 minutes during weekday.
- Leases 125 parking stalls in the Maple Valley/Black Diamond area.
- Markets/promotes increased service in the affected areas. GCA 6396



PIERCE TRANSIT, PACIFIC AVE. PEAK HOUR EXPANSION

V

Legislative District: 27, 29

Project Description: This project expands service on Pierce Transit's busiest route – Route 1 – by adding 26 peak-hour trips serving the Pacific Avenue corridor between Parkland and downtown Tacoma, providing 15-minute service frequency during the 6-8 a.m. and 3-6 p.m. commute periods. GCB 1508



PIERCE TRANSIT, 112TH AND PACIFIC TRANSIT IMP.

W

Legislative Districts: 29

Project Description: This project builds new transit stops with pedestrian access for east and westbound travelers on 112th Street and a northbound stop with a queue jump on Pacific/SR 7 for northbound transit service. By providing passenger-transfer facilities at this intersection, PT can implement frequent, direct service via Route 4 along 112th Street that avoids the 20-minute diversion south to the Parkland Transit Center. It will also save Pierce Transit \$500,000 in fuel costs.



INTERCITY TRANSIT, OLYMPIA-SEATTLE EXPRESS BUS

X

Legislative District: 2, 20, 22, 35

Project Description: This project extends Sound Transit's route 592 – currently operating between DuPont and Seattle – to Olympia. Expanding ST's regional express service to Thurston County will reduce vehicle trips, provide additional congestion relief along I-5 and improve public transportation and service transfer options between the South Puget Sound and Central Puget Sound. GCB 1504

INTERCITY TRANSIT, TUMWATER, DUPONT, LAKEWOOD

Legislative District: 2, 20, 22, 35

Project Description: This project creates new express service between Tumwater and Lakewood with connections to regional park and ride lots, bus and rail services. Increasing regional transit trips between Thurston and Pierce counties will help provide congestion relief along the I-5 corridor. This project also provides assistance for acquiring three hybrid coaches for the new express route. GCB 1503

FOR SALE 1.04 ACRES, I-5 INTERCHANGE, RIDGEFIELD WA Country Acres Union To Ell 211

CITY OF RIDGEFIELD PARK AND RIDE

Ζ

Y

Legislative District: 18

Project Description: This project includes acquisition and construction of a fully-improved, 88-space park and ride on an approximately 1.4 acre parcel at the junction of Interstate 5 and State Route 501 (Exit 14) in Ridgefield. The park and ride will include a bus stop and pull through for transit service. The lot will serve commuters travelling the I-5 corridor in the Vancouver/Portland metropolitan area and north to Seattle. GCB 1500



C-TRAN, FOURTH PLAIN BUS RAPID TRANSIT

AA

Legislative District: 49

Project Description: This project creates a high-capacity transit link between downtown Vancouver and Westfield Vancouver Mall/Transit Center along Fourth Vancouver Way and Fourth Plain Blvd. BRT will run every 10 minutes for 13 hours each weekday (total weekday service: 19 hours) and high service levels on weekends and holidays. Included are level-boarding stations and transit signal priority. GCB 1507



YAKIMA TRANSIT, FIRING CENTER PARK AND RIDE

AB

Legislative District: 4

Project Description: The project expands an existing park and ride lot. The existing lot has capacity for 40 vehicles. After the project is completed, the park and ride lot will have capacity for 114 vehicles. GCB 1512

Regional Mobility Grant Program 2013 Fourth Quarter Report Contact: Mark Eldridge, eldridm@wsdot.wa.gov or 360-705-7273 February 2014

BEN FRANKLIN TRANSIT, TULIP LANE PARK AND RIDE

Legislative District: 4


Project Description: This project grades, paves and stripes a current gravel park and ride owned by WSDOT. Landscaping, bicycle racks and signs are also included. This project also creates a bus turnout on adjoining Columbia Park trail with solar shelter and amenities, and will connect to nearby pedestrian and bicycle trails. GCB 1511

SPOKANE TRANSIT, CENTRAL CITY LINE

AD

Legislative Districts: 3

Project Description: The Central City Line will provide service between Gonzaga University and Browne's Addition by way of downtown Spokane. The service will feature modern electric trolleybuses with styling and features similar to streetcars travelling on overhead wires. This project will help reduce congestion, improve the transit network and improve pedestrian mobility. GCB 1513



Regional Mobility Grant Program 2013 Fourth Quarter Report Contact: Mark Eldridge, eldridm@wsdot.wa.gov or 360-705-7273 February 2014