



# **Recommendations Report**

**Submitted to** 

Governor Chris Gregoire

**Washington State Legislature** 

**December 2009** 

# **SR 520 Legislative Workgroup**

# **Westside members**

Representative Scott White 46th District Co-chair – SR 520 Legislative Workgroup

Representative Frank Chopp 43rd District Speaker of the House

Senator Ken Jacobsen 46th District

Senator Ed Murray 43rd District

Representative Jamie Pedersen 43rd District

# **Eastside members**

Senator Rodney Tom 48th District Co-chair – SR 520 Legislative Workgroup

Senator Eric Oemig 45th District Representative

Representative Ross Hunter 48th District

Representative Deborah Eddy 48th District

Representative Larry Springer 45th District

# Other members

Senator Mary Margaret Haugen 10th District Chair – Senate Transportation Committee

Representative Judy Clibborn
41st District
Chair – House Transportation Committee

Senator Dan Swecker
20th District
Joint Transportation Committee

Representative Dan Roach
31st District
Joint Transportation Committee

Commissioner Richard Ford Transportation Commission, King County

Secretary Paula Hammond Washington State Secretary of Transportation



# **Table of Contents**

I.	Recommendations	
	A. Background	
	B. Summary of Engrossed Substitute House Bill 2211 Requirements	1
	C. SR 520 Legislative Workgroup Recommendations	2
	D. Minority Statement	
	E. Why Now? SR 520 Program Schedule and Construction	
	F. Next Steps	6
II.	Process	11
	A. What did the Workgroup Hear?	
	B. Previous Legislative Direction	
III.	Design Recommendations and Costs	21
	A. Developing Options A+ and M	
	B. Independent Cost Expert Review Panel Executive Summary	
IV.	Financial Strategy	33
	A. Current Financial Plan and Remaining Gap	
	B. Financing Options Considered	
٧.	Public Outreach	39
	A. Public Outreach Opportunities	
	B. Draft Recommendations Outreach	
	C. Summary of Public Outreach Comments	
	D. Jurisdictional and Agency Letters Received	

# **Appendix**



# SR 520 Legislative Workgroup Recommendations Report

This document was prepared in response to Engrossed Substitute House Bill (ESHB) 2211. Section 3 of this bill created the SR 520 Legislative Workgroup to develop recommendations related to design options and financing strategy for the SR 520 corridor. Their report was due to the Governor and Legislature by January 1, 2010.

Project Managed by: Jennifer Ziegler, Transportation Policy Advisor

Governor's Executive Policy Office

Workgroup Administrator: Barbara Gilliland, Administrator

Parsons Brinckerhoff

With Staff Support from: Julie Meredith, SR 520 Program Director and

SR 520 Bridge Replacement and HOV Program staff

Document Prepared by: Parsons Brinckerhoff



# I. Recommendations

# A. Background

Passed in April 2009, Engrossed Substitute House Bill (ESHB) 2211 created the SR 520 Legislative Workgroup. The Workgroup consisted of all the legislators from the 43rd and 48th districts; two legislators from each of the 46th and 45th districts; the chairs of the legislative transportation committee; two legislators outside the SR 520 corridor on the joint transportation committee representing a legislative district outside the SR 520 corridor; the Secretary of the Washington State Department of Transportation; and the member of the transportation commission representing King County.

In July 2009, the SR 520 Legislative Workgroup (Workgroup) was formed with the following membership:

Westside Members	Eastside Members	Other Members
Representative Scott White 46 <sup>th</sup> District  Workgroup Co-Chair  Westside Subgroup Chair	Senator Rodney Tom, 48 <sup>th</sup> District <i>Workgroup Co-Chair</i>	Senator Mary Margaret Haugen, Chair, Senate Transportation Committee
Senator Ed Murray 43 <sup>rd</sup> District	Senator Eric Oemig 45 <sup>th</sup> District	Representative Judy Clibborn, Chair, House Transportation Committee
Senator Ken Jacobsen 46 <sup>th</sup> District	Representative Ross Hunter 48 <sup>th</sup> District	*Senator Dan Swecker Joint Transportation Committee
Representative Frank Chopp Speaker of the House 43 <sup>rd</sup> District	Representative Deborah Eddy 48 <sup>th</sup> District	Representative Dan Roach Joint Transportation Committee
Representative Jamie Pedersen, 43 <sup>rd</sup> District	*Representative Larry Springer 45 <sup>th</sup> District	Commissioner Richard Ford State Transportation Commission
		Secretary Paula Hammond Washington State Secretary of Transportation

<sup>\*</sup>Also served on the Westside Subgroup.

# B. Summary of Engrossed Substitute House Bill 2211 Requirements

ESHB 2211 directed the Workgroup to meet the following objectives:

- Review and recommend a financing strategy, in conjunction with the Washington State
  Department of Transportation, to fund projects in the SR 520 corridor that reflects the design
  options recommended by the Workgroup. Base the financing strategy on a total cost of all the
  intended projects in the SR 520 corridor, not to exceed \$4.65 billion,
- Recommend design options that provide for a full SR 520 corridor project that meets the needs of the region's transportation system while providing appropriate mitigation for the neighborhood and communities in the area directly impacted by the project;
- Form a Westside subgroup to conduct a detailed review and make recommendations on design options on the west side of the corridor, which extends from the west end of the floating bridge to I-5. The subgroup shall consult with neighborhood and community groups impacted by the potential design options;



- Consider forming an eastside subgroup to review current design options on the east side of the corridor, which extends from the east side of the floating bridge to SR 202;
- · Consult with the governor and legislators representing the primary users of SR 520; and
- Present a final report with recommendations on financing and design options to the legislature and the governor by January 1, 2010. The recommendations will include the Supplemental Draft Environmental Impact Statement (SDEIS) process for the SR 520 corridor.

# C. SR 520 Legislative Workgroup Recommendations

# **Draft Westside Design Recommendation**

Sponsor: Senator Ken Jacobsen, State Senator, 46<sup>th</sup> District Seconded: Representative Deborah Eddy, State Representative, 48<sup>th</sup> District

A motion of the SR 520 Legislative Workgroup recommending a Westside Design solution to inform the selection of a preferred alternative in the Supplemental Draft Environmental Impact Statement for SR 520 Bridge Replacement and HOV Program.

# **Background**

The SR 520 Legislative Workgroup was established in 2009 under ESHB 2211. The legislation directs the Workgroup to recommend design options that provide for a full SR 520 corridor project that meets the needs of the region's transportation system while providing appropriate mitigation for the neighborhood and communities in the area directly impacted by the project.

Further, it recommended that a west side subgroup be formed to conduct a detailed review and make recommendations on design options on the west side of the corridor, which extends from the west end of the floating bridge to I-5. It directed the subgroup to consult with neighborhood and community groups impacted by the potential design options.

# Motion

The Legislative Workgroup recommends adoption of the A+ Option (see Section III, Design Recommendations), developed during the consultation with the communities during the Westside Subgroup process as the preferred alternative for the Westside design. This option is preferred for the following reasons:

- It meets the purpose and need of the project and complies with statutory requirements to implement a six lane (four general purpose and two HOV lanes) bridge replacement project, and
- It meets the transportation needs of the corridor with the least impact to the surrounding environment, and
- It can be constructed within the \$4.65 billion financial threshold, and
- The impacts are covered within the current Supplemental Draft Environmental Impact Statement, and
- It meets the needs of transit providers within the SR 520 corridor and on local surface streets, and



 It has broad based support from local communities including the University District Community Council, Ravenna Bryant, and Friends of Seattle's Olmsted Park and regional organizations including the University of Washington, Seattle Chamber, King County Metro, and the Eastside Transportation Partnership.

Motion Passed: 11-2

Opposed: Representative Frank Chopp; Representative Jamie Pedersen

Absent: Senator Ed Murray; Representative Dan Roach Non Voting member: WSDOT Secretary Paula Hammond

# **Draft Financing Strategy**

Sponsor: Representative Ross Hunter, State Representative, 48th District Seconded: Representative Larry Springer, State Representative, 45th District

A motion of the SR 520 Legislative Workgroup recommending a financial strategy for funding the \$4.65 Billion SR 520 Bridge Replacement and HOV Program.

# **Background**

The Legislature established the SR 520 Legislative Workgroup in 2009 under ESHB 2211. The workgroup must review and recommend a financing strategy, in conjunction with the department, to fund the projects in the SR 520 corridor that reflect the design options recommended by the workgroup. The financing strategy must be based on a total cost of all the intended projects in the SR 520 corridor of no more than \$4.65 billion.

### Motion

The Legislative Workgroup recommends to the governor and legislature a financing strategy that includes:

- Use of the base funding previously identified, including early tolling of SR520 per Scenario 7, and
- The creation of, and early tolling of HOT lanes on I-90 as soon as is practicable, and
- The remaining gap to be filled by new FEDERAL or STATE revenue, to be identified in the next year or two, and
- IF THAT DOESN'T HAPPEN, THEN general tolling of I-90 to fill the gap starting no sooner than 2014.

The group also recommends the pursuit of cost savings by further refinement of cost estimates and design.

Motion Passed: 12-0

Absent: Senator Ed Murray; Representative Frank Chopp; Representative Dan Roach

Non Voting member: WSDOT Secretary Paula Hammond

# D. Minority Statement

Sponsor: Speaker Frank Chopp, State Representative 43rd District Sponsor: Jaime Pedersen, State Representative, 43rd District

We do not support the recommendations on the design nor the financing strategy for SR 520. We feel it is necessary to issue this statement because the recommendations do not accomplish the goal of maximizing the region's transportation and transit systems in a manner that adequately addresses the



concerns of the communities most directly impacted by the project. Further, the deadlines set for the completion of the supplemental draft environmental impact statement and the 2014 bridge opening are artificial and do not encourage resolution of the issue. Absent a commitment to engage in genuine discussion for a more viable option, we recommend that the Washington State Department of Transportation (WSDOT) address the immediate safety concerns on the existing bridge and work with the affected neighborhood communities and the City of Seattle to find a long term solution that better serves the region.

Since 2007 we have been negotiating in good faith to make significant investments for a bridge project that—in addition to addressing safety concerns and increasing capacity—would create effective connections for bus rapid transit to the light rail station at the University of Washington. The design option recommended by the Workgroup does not accomplish this goal. Option A+ depends on a second bascule drawbridge crossing the Montlake Cut to provide transit connection to Montlake Boulevard from the SR 520 corridor. Dependence on a drawbridge that is subject to unpredictable openings for up to 18 hours a day interrupts the flow of traffic and can hardly be considered an "effective connection" as required by RCW 47.01.408. To be effective, a transit solution must minimize delays and maximize connectivity. Option A+ does neither. Rather it compounds the problem by causing additional damage to the neighborhoods of our district.

In addition to our concerns about transit, we will point out that none of the options reviewed by the Workgroup can be completely funded under the Workgroup's recommended financing strategy. This strategy is based on the hope that state and federal funds will materialize and also assumes that the Legislature will vote to authorize high tolls on both SR 520 and Interstate 90. Even with high tolling, financing for option A+ falls short, when the total cost of the project (construction and interest cost on bonds) are taken into account. A complete and realistic financing plan will take time. Therefore, there is no need to rush and move forward on a flawed design option based on artificial deadlines set by WSDOT.

Finally, we are disappointed that the Workgroup missed the opportunity to reach a solution for SR 520 that is right for the region and respectful of those directly impacted by the project. The residents of the communities we represent see the traffic jams every day. They are the ones who will live with years of construction. Option A+ will not alleviate these concerns; rather it will bring adverse traffic, noise, and environmental issues to the area. We can and should do better.

On behalf of the communities in our district we state our strong opposition to Option A+ and recommend that the immediate focus be placed on addressing the safety concerns via retrofit or rebuild of the existing four-lane bridge from Madison Park to I-5. This can be done for less cost and similar timing as the group's recommended option. We will continue to work with the State, the City of Seattle and the Governor to move forward on a final design that best ensures safety, neighborhood protections, and transit integration.

We will provide additional information and materials to support our position.

# E. Why Now? SR 520 Program Schedule and Construction Background

Since WSDOT published the Draft EIS for the SR 520 Bridge Replacement and HOV Project in August 2006, a number of circumstances have changed. One key change is the 2007 legislation that established the Westside mediation process (ESSB 6099) and the mediation group's development of three new 6-lane design options for the Seattle portion of SR 520.



WSDOT decided to prepare an SDEIS to allow the mediation designs, which are substantially different from those studied in the Draft EIS, to be evaluated fully before a decision is made on a preferred alternative. The project limits of the SDEIS are set at I-5 on the west and Evergreen Point Road on the east. The Evergreen Point Floating Bridge is included within these project limits.

In addition to the designs that resulted from mediation, the SDEIS contains additional detail and analysis—including information on construction impacts, mitigation measures, and transit operations—that was requested in public and agency comments on the Draft EIS. Including this information in the SDEIS allows agencies, tribes, and the public to review and comment on it prior to a final decision.

# **Legislative Workgroup**

The Workgroup was established to develop recommendations to the legislature and governor on the Westside design options and to develop a program financing strategy. The design option recommendations will be considered as input into the SDEIS process.

The Workgroup has received extensive input from mediation participants, permitting agencies, transit agencies, local jurisdictions and other local stakeholders about ideas for modifying the mediation design options. These ideas were intended to reduce costs and/or to better achieve local interests, goals and other project objectives. WSDOT has assisted with layout of the new concepts, but has done only minimal engineering design on them. These revisions are more fully described in Chapter III, Design Recommendations. These revisions generally included:

- Modifying Option A to increase mobility by adding an eastbound HOV direct-access on-ramp from Montlake Boulevard, adding a Lake Washington Boulevard eastbound on-ramp and westbound off-ramp, and using the Option L roadway profile for improved stormwater management.
- Revising Option K to develop a new Option M, which would keep a modified single-point urban interchange (SPUI), add ramps, and replace the sequential excavation method tunnel with an immersed tube tunnel that would be built by excavating across the Montlake Cut rather than tunneling below it.

Another key change that has taken place since publication of the Draft EIS is the development of a new project that would build pontoons to be ready to more quickly replace the Evergreen Point Bridge should catastrophic failure occur. The SR 520 Pontoon Construction Project would construct new pontoons that would be used to restore the existing traffic capacity of the Evergreen Point Bridge in the event of a catastrophic failure. WSDOT is preparing an EIS to evaluate the effects of building these pontoons and storing them until they are needed. These pontoons cannot be transported and assembled on the lake until either 1) a catastrophic failure occurs or 2) a decision is reached as part of the I-5 to Medina: Bridge Replacement and HOV Project. Having pontoons ready for such a catastrophic failure would allow the bridge to be restored several years faster than if the pontoons were constructed in response to a disaster. This would, in turn, reduce adverse effects on traffic and the regional economy. Two possible pontoon construction sites in Grays Harbor are being analyzed in the EIS.

Maintaining the schedule of the SDEIS is critical to maintaining the schedule to replace the floating bridge portion of the corridor. In January 2008, Governor Gregoire directed WSDOT staff to develop an accelerated plan and schedule to replace the vulnerable SR 520 structures. That resulted in a letter to the legislature from the governor in March 2008 indicating the need to move forward more quickly and outlining how that would be achieved by opening the new bridge to drivers in 2014. That letter supported legislative action that occurred in 2008 to move the project forward. Move forward with



construction of the bridge replacement is tied to the completion of the SDEIS process on the I-5 to Medina segment of the corridor. As a result, in order to meet the 2014 schedule a preferred alternative must be selected by spring 2010 to complete the environmental process and begin construction by 2012.

The graphic on page 11 outlines the schedule for the various projects that make up the SR 520 Bridge Replacement and HOV Program. The critical path for work continuing across Lake Washington is the I-5 to Medina: Bridge Replacement and HOV Project.

# F. Next Steps

The National Environmental Policy Act (NEPA) allows lead agencies to identify a preferred alternative at the Draft EIS stage or to wait until the Final EIS is published. WSDOT has designated the 6-Lane Alternative as the agency's preferred alternative. However, a preferred design option for the Westside interchange has not yet been identified. The preferred option will not be identified until the Final EIS, after agencies and the public have had an opportunity to comment on the choices and the legislative work group has released its findings.

After publication of the SDEIS, a Final EIS and Record of Decision (ROD) will be prepared to:

- Respond to comments received on both the Draft EIS and SDEIS
- · Identify a preferred alternative
- Provide additional detail on mitigation measures and commitments that would be incorporated into project construction and operation

# **Preferred Alternative**

Based on the current schedule, the co-lead agencies expect to identify a preferred design option for the SR 520 project in early 2010.

The preferred design option may be one of those evaluated in the SDEIS, or it may be a minor variation on, or combination of, the existing options. Should any new design variations with significantly greater environmental effects be proposed, they would likely need to be evaluated in another supplemental environmental document. This would change and extend the project schedule.

When the Workgroup's deliberations began, WSDOT was already well underway in its NEPA evaluation of Options A, K, and L. Since designs for the modified options have not been fully developed, it is difficult to say exactly how their environmental effects would compare with those of the original design options. If a new or "hybrid" design option were chosen as an outcome of the Workgroup process, WSDOT would reevaluate the SDEIS environmental analysis after publication to determine whether its impacts are within the range already identified. If the changes are within the range of the impacts already disclosed they would simply be described in the Final EIS. However, if the changes resulted in new, substantive impacts that had not been previously evaluated, additional supplemental analysis would be required.

Preliminary analysis of Option M suggests more time would be necessary to address the environmental impacts of this option. The Independent Cost Expert Review Panel's report states that, "Nonetheless, because the Montlake Cut is an environmentally sensitive area, we believe the permitting of Option M's wetlands impacts will be very risky and very costly to mitigate. We also note that Option M's construction impacts do not seem to have been studied in any of the existing SEPA or NEPA documents, so adopting Option M would require an immediate six-month delay to revise the



environmental documents. And we believe there would be a high likelihood of a much longer delay (12 to 24 months) in order to negotiate the permitting issue with the US Army Corps of Engineers."

# Final EIS and ROD

When the Final EIS has been issued, FHWA will prepare a Record of Decision, which documents the course of action it has decided upon as the federal lead agency. It will identify the selected alternative, explain the alternatives considered, and specify an "environmentally preferable alternative." It will also explain how the lead agencies plan to implement mitigation measures and conservation actions in compliance with NEPA and other laws.

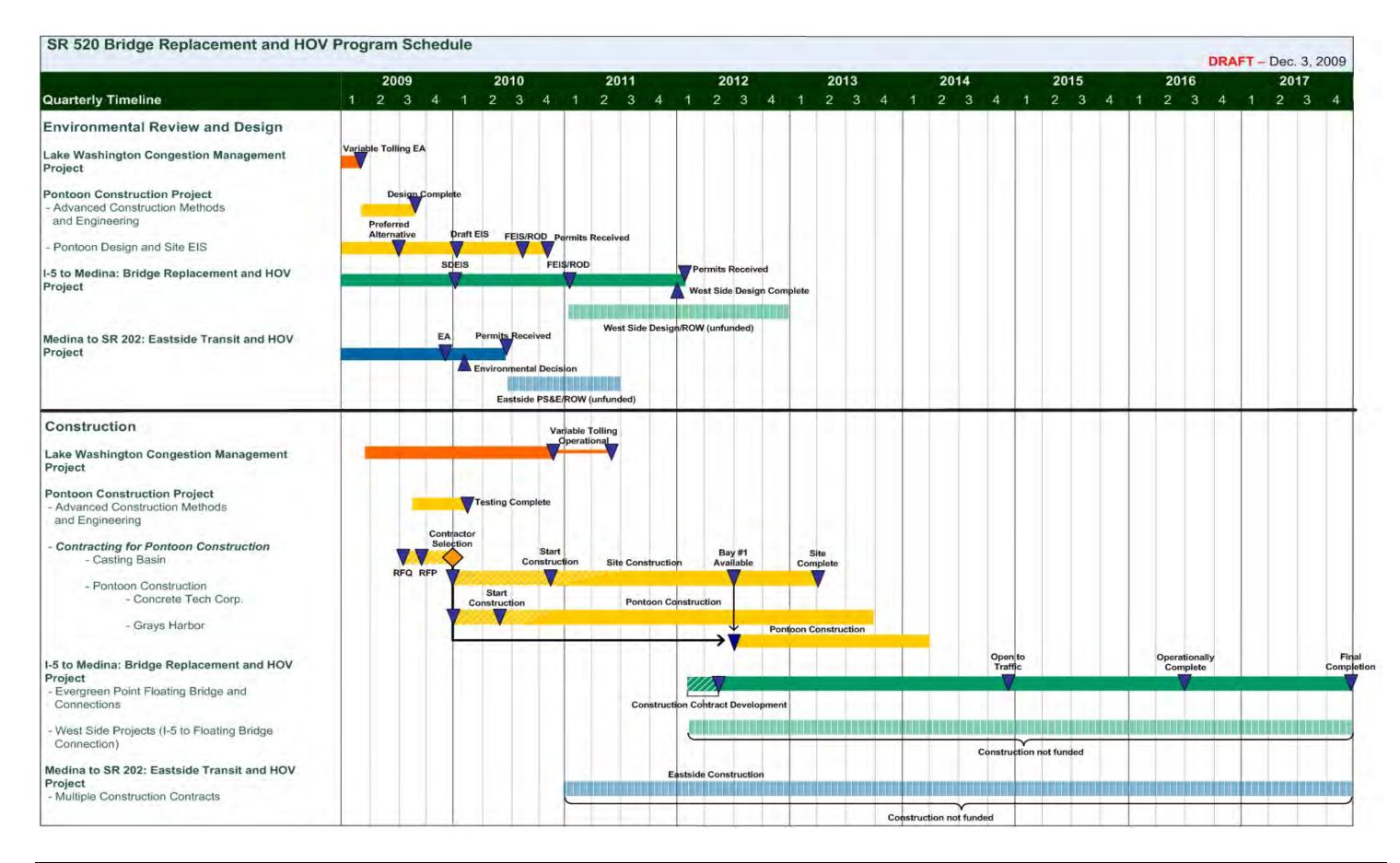
The ROD is the conclusion of the NEPA process and signals the beginning of project implementation. WSDOT will further develop the engineering design for the project, including additional detail on project phasing, construction staging, and construction techniques. Having a preferred design option will allow WSDOT to develop more specific designs for mitigation measures, which will be documented in project permit applications. These designs will be prepared by WSDOT and FHWA, in cooperation with the affected jurisdictions and resource agencies.

# **Financing**

With the completion of the environmental documents the project will be ready to move ahead. Some funding is currently available to begin that work. However, in order to continue progress towards construction on the current timeline, additional funding will be necessary. As the schedule on page 9 notes, the ROD is expected in early 2011 on the I-5 to Medina segment. Full funding of this section is needed at that time to move forward with the floating bridge replacement and final design and phased construction of the 6 lane corridor.









# **II. Process**

The Workgroup held nine meetings – six meetings with the full Workgroup, including two working sessions; and three meetings with the Westside Subgroup. In addition, two public meetings were held. A community forum was held in Bellevue, sponsored by Representative Eddy, at the mid-point in the process, and a Town Hall public meeting held in the University District to solicit public comments on the draft recommendations. The Workgroup held their initial meeting in July 2009 to elect co-chairs for the Workgroup, review a work plan, and set operating rules.

A copy of the approved Rules and Operating Procedures is included in the Appendix. The graphic on page 17 summarizes Workgroup's work plan and the public outreach that was conducted as part of the process.

# A. What did the Workgroup Hear?

The co-chairs recognized that there were multiple stakeholder perspectives and interests held by interest groups and the neighborhoods related to improving the SR 520 corridor. They believed it was critical to have a balanced and open process to allow all comments and opinions to be heard and that it was time to make the decisions necessary to move the project forward. "Doing nothing is not an option," and a commitment to meeting the goals of the legislation was paramount.

As a result, the work plan was designed to bring forward the different perspectives and interests throughout the corridor. Below is a summary of the groups that provided input to the Workgroup.

# **Neighborhoods**

The Workgroup engaged the community and neighborhood advocates involved in the development of solutions for the Westside design. This included neighborhoods immediately adjacent to the SR 520 corridor as well as communities to the north and south that rely on access to and from SR 520. The advocates were afforded opportunities to present their priorities and goals to the Westside Subgroup and the full Workgroup. All the advocates emphasized the importance of meeting the local and regional transportation needs of the area by providing transit accessibility and reliability. Each Westside design option contained different elements to meet the various constituent and community concerns, but all recognized the need for increased mobility in the corridor and surrounding areas. These conversations led the Workgroup to direct WSDOT staff to work with the proponent groups to refine their options to address the goals of the Workgroup in identifying a design that fit within the \$4.65 billion cap.

WSDOT met with the Option K proponents five times and these discussions resulted in Option M and met with the A and L proponents twice to refine Option A and L to the Option A+. These options are more fully described in Chapter III, Design Recommendations.

# **Resource and Permitting Agencies**

On September 22, 2009, the full Workgroup heard from nine agencies with jurisdiction in the SR 520 corridor. These included:

- Federal Highway Administration
- US Environmental Protection Agency
- US Army Corps of Engineers
- National Marine Fisheries Service
- US Fish and Wildlife Service



- Washington Department of Ecology
- Washington State Recreation and Conservation Office
- Washington Department of Fish and Wildlife
- Washington Department of Archaeology and Historic Preservation

Each agency director or manager provided an overview of their agency's responsibility for the resources the project would affect. The area surrounding the SR 520 corridor is rich in natural resources, many of which are protected through federal and state law. The laws and policies of all the resource agencies require a project design to first avoid, then to minimize, and lastly to mitigate impacts on environmental resources. Of particular note are the numbers of regulations over the aquatic environment involving fish, fish habitat, and wetlands. The agencies with built environment responsibilities described their historic, cultural, and park regulations.

Many of the agencies stated that, based on their current understanding of the design options, Option A appeared to have the least impact on the resources within their jurisdiction. The US Corps of Engineers highlighted that the in-water filling of aquatic resources associated with Option K would render that option highly unlikely to be permitted, given that other available options would avoid impacts.

Representatives from the federal agencies (US EPA, US Corps of Engineers, and the Services) explained the connection between their permit processes and Tribal Government input. Tribal interests in the project area include treaty rights to harvest fish in usual and accustomed fishing areas; in addition, portions of the project have cultural significance, particularly Foster Island.

### **Transit**

Many references are built into the legislation regarding transit accommodation throughout the corridor. There is an interest to build an effective connection with the new Sound Transit light rail station at the University of Washington and in the future to not preclude the addition of high capacity transit or light rail in the corridor. These elements have been covered in the following legislation and documentation.

# RCW 47.01.408

"(1) The state route number 520 bridge replacement and HOV project shall be designed to provide six total lanes, with two lanes that are for transit and high-occupancy vehicle travel, and four general purpose lanes. (2) The state route number 520 bridge replacement and HOV project shall be designed to accommodate effective connections for transit, including high capacity transit, to the light rail station at the University of Washington."

# RCW 47.01.405

". . . The state must take the necessary steps to move forward with a state route number 520 bridge replacement project design that provides six total lanes, with four general purpose lanes and two lanes that are for high occupancy vehicle travel that could also accommodate high capacity transportation, and the bridge shall also be designed to accommodate light rail in the future. High occupancy vehicle lanes in the state route 520 corridor must also be able to support a bus rapid transit system."

# RCW 47.01.410

"As part of the state route number 520 bridge replacement and HOV project, the governor's office shall work with the department, sound transit, King county metro, and the University of Washington, to plan for high capacity transportation in the state route number 520 corridor. The



parties shall jointly develop a multimodal transportation plan that ensures the effective and efficient coordination of bus services and light rail services throughout the state route number 520 corridor. The plan shall include alternatives for a multimodal transit station that serves the state route number 520-Montlake interchange vicinity, and mitigation of impacts on affected parties. The high capacity transportation planning work must be closely coordinated with the state route number 520 bridge replacement and HOV project's environmental planning process, and must be completed within the current funding for the project. A draft plan must be submitted to the governor and the joint transportation committee by October 1, 2007. A final plan must be submitted to the governor and the joint transportation committee by December 2008."

In a letter from Secretary Paula Hammond to Governor Chris Gregoire in February 2008, WSDOT confirmed that the design of lids and tunnels east of Montlake Boulevard will accommodate efficient and effective bus rapid transit in the SR 520 corridor and will not preclude opportunities for transit in the future.

Sound Transit and King County Metro Transit presented several times to voice their needs and concerns. It was noted that approximately 60% of the transit riders in the area use local service provided by King County on surface streets. This means that congestion on Montlake Boulevard is a concern for providing effective transit service. In addition, funding for on-going operations will also be needed to address the added service required from the removal of the Montlake Flyer stop.

# **Other Stakeholders**

The Workgroup also heard from other stakeholders in the area including:

- · Mayor of Bellevue, Grant Degginger
- Seattle City Council President, Richard Conlin
- US Coast Guard regarding bridge opening restrictions
- University of Washington School of Forest Resources and Seattle Parks Department regarding management of the Arboretum collection
- University of Washington

# **Finance**

The Workgroup identified and researched various funding options for the program. They also reviewed the current state revenues and tolling funding already authorized and how it was being used, including looking at the timing of when funding would be necessary to continue moving the project forward. Starting on October 20, 2009, the Workgroup heard about:

- Federal reauthorization including TIGER Grant requests
- State Legislature's Joint Transportation Committee funding study
- · Tolling options
- Local and regional funding options including Transportation Benefit District and Regional Transportation Improvement District options

# **Independent Cost Expert Review Panel**

The Workgroup heard from an independent cost expert review panel (Cost ERP) led by Don Forbes, former Secretary of the Oregon State Department of Transportation, and made up of geotechnical, environmental mitigation, cost estimating, tunnel construction and mega project management



experts. The Workgroup directed the panel to review the methodology used to produce the cost estimates released by WSDOT in November 2008.

A summary of the review is included in Chapter 3, Design Recommendations. The panel stated that the WSDOT cost estimation process is "well managed, with a good rationale" for the development of costs. They identified areas for further investigation to reduce costs in all alternatives and noted there were areas where costs may need to be increased.

In the Phase I review there were several risks identified with Options K and L. As a result the proponent groups identified suggested changes that led to the creation of Options A+ and M. The Workgroup requested that the panel review the preliminary cost estimate for these options as well. A summary of the Cost ERP findings is contained in Chapter III, Design Recommendations.

# **WSDOT Support**

WSDOT staff supported the Workgroup throughout the process in the following ways:

- Met with and provided technical assistance to the proponent groups.
- Provided data for and supported the independent cost expert review panel.
- Presented the Workgroup with information and answered questions regarding the program schedule, environmental and operations analysis, and design elements of the Options A, K, L, A+ and M, tolling and funding.
- Participated in the mid-process Eastside Town Hall meeting, Seattle City Council Committee of the Whole briefing and Workgroup Town Hall meeting.
- Responded to questions and data requests submitted to the Workgroup e-mail.

The technical information related to the design and the impacts for each option is summarized in the Comparison of SR 520 Westside Options tables on pages 18–21. These were provided to the Workgroup in order to compare information between options more easily.



	OPTION A	OPTION K	OPTION L	A+ HYBRID	OPTION M
			COST		
Total Program cost	\$4.526B - \$4.802B	\$6.574B - \$6.672B	\$5.066B - \$5.146B	\$4.433B - \$4.631B*	\$5.862B*
West side	\$2.022B - \$2.298B	\$4.070B - \$4.168B	\$2.562B - \$2.642B	\$2.159B*	\$3.358B*
I-5 Portage Bay Bridge Montlake	\$322M \$482M \$442M	\$322M \$414M \$2.346B	\$322M \$426M \$701M	\$322M \$375M - \$475M \$448M	\$322M \$446M \$1.800B
West approach	\$776M	\$988M	\$1.113B	\$894M	\$790M
			DESIGN		
Common to all Options	<ul> <li>Removal of the Montlake Freew</li> <li>Six-lane corridor with a 4+2 con</li> <li>Lid in the Montlake area.</li> </ul>	nd from I-5. e ramps would be reconstructed with general vay Transit Station and relocated function. ifiguration (one HOV and two general-purpos	se lanes in each direction).		
Portage Bay Bridge	<ul> <li>Replace with a seven-lane bridge (110 feet wide).</li> </ul>	<ul> <li>Replace with a six-lane bridge (100 feet wide).</li> </ul>	<ul> <li>Replace with a six-lane bridge (100 feet wide).</li> </ul>	<ul> <li>Replace with a seven-lane bridge (110 feet wide).</li> </ul>	<ul> <li>Replace with a six-lane bridge (100 feet wide).</li> </ul>
Montlake Interchange	The interchange would remain in the same location as today. A new bascule bridge would be constructed over the Montlake Cut. Westbound transit off-ramp to Montlake Boulevard.	<ul> <li>A new depressed interchange would be constructed to the east of Montlake Boulevard.</li> <li>Ramps would be constructed to the north through a sequential excavation method tunnel under the Montlake Cut and to the south near the Arboretum.</li> <li>Direct HOV access ramps to and from the east on SR 520.</li> </ul>	A new elevated interchange would be constructed to the east of Montlake Boulevard. Ramps would be constructed to the north across a new bascule bridge over the Montlake Cut and to the south near the Arboretum. Direct HOV access ramps to and from the east on SR 520.	The interchange would remain in the same location as today A new bascule bridge would be constructed over the Montlake Cut. Direct access ramps to and from the east on SR 520.	Interchange with additional ramp connections to Montlake Boulevard and Lake Washington Boulevard would be constructed to the east (TBD). Immersed tube tunnel concept under Montlake Cut. Number of lanes on ramps at interchange with SR 520 (TBD). Configuration of the Montlake Boulevard and Pacific Street Intersection to improve local congestion (TBD).
West Approach	<ul> <li>The bridge structure would be wider and higher over Foster Island than today.</li> <li>Between Foster Island and the floating bridge, the roadway is low and flat resulting in less than desirable stormwater treatment.</li> </ul>	<ul> <li>The bridge structure would be wider and the highway would be under a lid at Foster Island.</li> <li>The tunnel approach ramps would require fill into Union Bay (boat section).</li> </ul>	The bridge structure would be wider and higher over Foster Island than today. The slope of the bridge would have a gradual and constant slope to allow stormwater to flow to land.	Ramp connection to Lake Washington Boulevard (TBD). The bridge structure would be wider and higher over Foster Island than today. The slope of the bridge would have a gradual and constant slope to allow stormwater to flow to land.	<ul> <li>Pedestrian connection over SR 520 at Foster Island (TBD).</li> <li>Height of the bridge and the navigation channel clearances (TBD).</li> </ul>

# NOTES

	OPTION A	OPTION K	OPTION L	A+ HYBRID	OPTION M
		TR	AFFIC OPERATIONS		
Common to all options	Six-lane alternative provides a travel tim     Added shoulder width improves corridor     Removal of the Montlake Freeway Trans	safety and reliability.		are using the local service. en the transit service and the University Link ast an average of five minutes during the off-	
Local	Improves overall local traffic operations compared to No Build.     Lowest volumes in the Arboretum.     Highest diversion to other neighborhoods.	Improves overall local traffic operations compared to No Build.     Traffic volumes increase through the Arboretum compared to No Build.     Provides full access to SR 520 from the north and south of Montlake Cut.	Improves overall local traffic operations compared to No Build.	Improves overall local traffic operations compared to No Build.     Traffic volumes through the Arboretum are similar to No Build.	Pending modeling, assumed to improve overall local traffic operations similar to Option K.     Traffic volumes increase through the Arboretum compared to No Build.
Transit	<ul> <li>Drawbridge openings affect SR 520 buses and the local transit service during off-peak hours.</li> <li>Improved local transit times over No Build.</li> </ul>	<ul> <li>SR 520 buses bypass the drawbridge openings during the off-peak hours.</li> <li>Local bus service adversely affected by increased local congestion.</li> </ul>	SR 520 buses use new drawbridge thus slightly reducing travel times during the off-peak hours.     Local bus service adversely affected by increased local congestion.	Drawbridge openings affect SR 520 buses and the local bus service during off-peak hours.     Preferred option by King County Metro and University of Washington.	<ul> <li>SR 520 buses bypass the drawbridge openings during the off-peak hours.</li> <li>Transit shares ramps with general- purpose traffic to enter and exit SR 520.</li> </ul>
Construction	Requires capacity improvements on Montlake Boulevard to the south.     Lowest number of construction truck trips.	Requires capacity improvements on Montlake Boulevard to the south. Highest number of truck trips compared to all options. Closes NE Pacific Street during construction. Redirects traffic to Pacific Place. High level of construction delay. Removes bus layover space during construction.	Requires capacity improvements on Montlake Boulevard to the south. Highest number of truck trips compared to all options. Closes Pacific Street intersection during construction. Redirects traffic to Pacific Place. High level of construction delay. Removes bus layover space during construction.	Low level of construction truck trips.	Similar to Option K.     Medium level of construction truck trips.

	NOTES	4
-		
-		
-		
- 1		
- 1		
- 1		
- 1		
- 1		
- 1		
- 1		
- 1		
- 1		
- 1		
-		
-		
-		l
-		
-		
-		4

	OPTION A	OPTION K	OPTION L	A+ HYBRID	OPTION M
		ENVI	RONMENTAL		
Impacts covered in SDEIS?	Yes	Yes	Yes	Yes	Will require additional supplemental analysis of the immersed tube tunnel and traffic operations.
Construction Impacts	<ul> <li>In-water construction and work bridges would affect aquatic resources and wetlands.</li> <li>Access disruptions to parks and trails.</li> <li>Noise impacts on neighborhoods adjacent to the alignment (including pile driving).</li> <li>Increased traffic congestion from haul and detour routes.</li> </ul>	<ul> <li>In-water construction and work bridges would affect aquatic resources and wetlands.</li> <li>Access disruptions to parks and trails.</li> <li>Noise impacts on neighborhoods adjacent to the alignment (including pile driving).</li> <li>Increased traffic congestion from haul and detour routes.</li> <li>Additional disruption and noise in East Montlake/McCurdy Parks and along west shore of Union Bay due to construction of boat section and depressed interchange.</li> </ul>	<ul> <li>In-water construction and work bridges would affect aquatic resources and wetlands.</li> <li>Access disruptions to parks and trails.</li> <li>Noise impacts on neighborhoods adjacent to the alignment (including pile driving).</li> <li>Increased traffic congestion from haul and detour routes.</li> <li>Would not include boat section and depressed interchange.</li> </ul>	<ul> <li>In-water construction and work bridges would affect aquatic resources and wetlands.</li> <li>Access disruptions to parks and trails.</li> <li>Noise impacts on neighborhoods adjacent to the alignment (including pile driving).</li> <li>Increased traffic congestion from haul and detour routes.</li> </ul>	Effects have not been analyzed.     Option requires in-water dredging for open-cut trench across Montlake Cut and resulting effects on tribal treaty fishing.
Permanent Impacts	Would displace three residences and the Museum of History and Industry in Seattle. Would displace part of National Oceanic and Atmospheric Administration facilities. Fill 0.1 acres of wetlands. Shade 3.2 acres of wetlands. Fill 0.5 acres of open water. 5.6 acres of park land converted to right-of-way.	Would displace one residence and the Museum of History and Industry. Fill 1.8 acres of wetlands. Shade 2.8 acres of wetlands. Fill 2.7 acres of open water. 7.6 acres of park land converted to right-of-way.	Would displace one residence and the Museum of History and Industry in Seattle. Fill 0.3 acres of wetlands. Shade 4.3 acres of wetlands. Fill 0.6 acres of open water. 7.1 acres of park land converted to right-of-way. Enhanced treatment for west approach stormwater.	Would displace three residences and the Museum of History and Industry in Seattle.     Would displace part of National Oceanic and Atmospheric Administration facilities.     Enhanced treatment for west approach stormwater.	Full design not determined at this time, not possible to calculate impacts.

# NOTES



# **SR 520 Bridge Replacement and HOV Program**



I-5 to Medina: Bridge Replacement and HOV Project

# **COMPARISON OF SR 520 WESTSIDE OPTIONS:** Data Sheet

	No Build	Opt	ion A	Opti	on K	Optio	on L	A+ Hybrid	Option M
		base 1	suboption <sup>2</sup>	base	suboption <sup>3</sup>	base	suboption 7		143724 14512
Cost									
Year of Expenditure (billions)		2.022	2.298	4.070	4.168	2.562	2.642	1.929 - 2.127	3.358
Traffic Operations (Year 2030)									
Local Traffic (AM/PM Peak, bi-directional)									
Crossing the Montlake Cut (vehicles per hour)	4500/6200	4300/6000	4300/6200	5900/8200	5900/8200	7300/9200	7300/9200	4300/6200	Not available
In the Arboretum (vehicles per hour)	1800/1800	900/1200	1900/1800	2000/2100	2000/2100	2000/2100	2000/2100	1900/1800	Not available
Average local travel time (minutes)	25	10	8	11	Not available	12	Not available	8	Not available
Freeway Traffic (AM/PM Peak, bi-directional)									
Floating Bridge (vehicles per hour)	8700/8700	8700/8700	9100/8900	9100/9200	9100/9200	9100/9200	9100/9200	9100/8900	Not available
Portage Bay Bridge (vehicles per hour)	7500/7600	8000/7900	7600/7400	7700/7200	7700/7200	7700/7200	7700/7200	7600/7400	Not available
Transit (minutes)									
Local peak travel times (Madison-Mntlk Tri/Mntlk Tri-McGraw)	45/9	18/5	10/5	23/3	Not Available	28/5	Not Available	10/5	Not available
Peak travel time to/from SR 520/Montlake Triangle	5/10	5/6	4/4	6/5	Not Available	5/6	Not Available	4/4	Not available
Non-vehicular			Regional trail	across Lake Washing	ton. Connectivity wit	h local paths.			
Environmental Resources-Construction Effects									
Park Effect (Acres)		5.10	5.4	7.00	7.00	6.30	6.30	5.40	Not available
Section 6(f) Resource Effect (Acres)		2.99	2.99	5.2	5.2	4.28	4.28	2.99	Not available
Wetland Fill Effect (Acres) <sup>6</sup>		0.6	0.5	1.1	1.1	0.6	0.70	0.7	Not available
Wetland Shade Effect (Acres)		6.4	6.93	8.1	8.2	6.4	6.40	6.8	Not available
Wetland Buffer Fill Effect (Acres) <sup>6</sup>		2.80	3.00	3.30	3.40	2.90	3.00	3.2	Not available
Wetland Buffer Shade Effect (Acres)		0.20	0.30	0.60	0.60	0.20	0.20	0.3	Not available
Open Water Fill Effect (Acres) <sup>7</sup>		0.20	0.20	0.30	0.30	0.20	0.20	0.2	Not available
Open Water Shade Effect (Acres) <sup>7</sup>		13.40	13.40	10.60	10.60	12.20	12.20	13.40	Not available
Environmental Resources-Permanent Effects <sup>5</sup>									
Park Effect (Acres)		5.6	5.6	7.6	7.6	7.1	7.1	5.6	Not available
Section 6(f) Resource Effect (Acres)		3.04	3.04	4.94	4.94	3.88	3.88	3.04	Not available
Section 6(f) Resource- Subterranean Easement (Acres) <sup>8</sup>		0.02	0.02	0.4	0.4	0.09	0.09	0.02	Not available
Wetland Fill Effect (Acres)		0.1	0.6	1.8	1.9	0.3	0.4	0.2	Not available
Wetland Shade Effect (Acres)		3.2	3.4	2.8	2.9	4.3	4.4	3.3	Not available
Wetland Buffer Fill Effect (Acres)		0.7	2.98	5.5	5.6	1.6	1.7	0.8	Not available
Wetland Buffer Shade Effect (Acres)		4.3	3.7	4.4	4.4	5.9	6.0	4.3	Not available
Open Water Fill Effect (Acres) <sup>9</sup>		0.5	0.6	2.7	2.7	0.6	0.6	0.6	Not available
Open Water Shade Effect (Acres) <sup>9</sup>		14.5	16.1	13.5	13.5	16.0	16.0	16.1	Not available
Full Property Acquisitions (number of parcels) <sup>10</sup>		7	7	6	6	5	5	7	Not available
Design				,		-	-		.vo. svondbie
Number of lanes on Portage Bay Bridge		7	7	6	6	6	6	7	Not available
Number of lanes at Marsh Island		9	10	12	12	12	12	10	Not available
Method to cross the Montlake Cut		Bascule Bridge		SEM Tunnel	SEM Tunnel	Bascule Bridge	Bascule Bridge	Bascule Bridge	



# **B.** Previous Legislative Direction

The Washington State Legislature has passed several pieces of legislation pertaining to the SR 520 Bridge Replacement and HOV Program. The Appendix contains a summary of all legislation related to the SR 520 Bridge Replacement and HOV Program. The Workgroup discussed the specific references to the six lane configuration, transit connections, and tolling. Below is a summary of the references that were discussed with the Workgroup.

# **Requirements Regarding Six Lanes and Transit Connections**

# ESHB 2211—Section 3(3)

"All design options considered or recommended by the state route number 520 work group must adhere to RCW 47.01.408."

# RCW 47.01.408

"(1) The state route number 520 bridge replacement and HOV project shall be designed to provide six total lanes, with two lanes that are for transit and high-occupancy vehicle travel, and four general purpose lanes. (2) The state route number 520 bridge replacement and HOV project shall be designed to accommodate effective connections for transit, including high capacity transit, to the light rail station at the University of Washington."

# **Other Requirements Regarding Six Lanes**

# RCW 47.01.405

"The legislature finds that the replacement of the vulnerable state route number 520 corridor is a matter of urgency for the safety of Washington's traveling public and the needs of the transportation system in central Puget Sound. The state route number 520 floating bridge is susceptible to damage, closure, or even catastrophic failure from earthquakes, windstorms, and waves. Additionally, the bridge serves as a vital route for vehicles to cross Lake Washington, carrying over three times its design capacity in traffic, resulting in more than seven hours of congestion per day. Therefore, it is the conclusion of the legislature that time is of the essence, and that Washington state cannot wait for a disaster to make it fully appreciate the urgency of the need to replace this vulnerable structure. The state must take the necessary steps to move forward with a state route number 520 bridge replacement project design that provides six total lanes, with four general purpose lanes and two lanes that are for high occupancy vehicle travel that could also accommodate high capacity transportation, and the bridge shall also be designed to accommodate light rail in the future. High occupancy vehicle lanes in the state route 520 corridor must also be able to support a bus rapid transit system."

# **Other Requirements Regarding Transit Connections**

### RCW 47.01.410

"As part of the state route number 520 bridge replacement and HOV project, the governor's office shall work with the department, sound transit, King county metro, and the University of Washington, to plan for high capacity transportation in the state route number 520 corridor. The parties shall jointly develop a multimodal transportation plan that ensures the effective and efficient coordination of bus services and light rail services throughout the state route number 520 corridor. The plan shall include alternatives for a multimodal transit station that serves the state route number 520–Montlake interchange vicinity, and mitigation of impacts on affected parties. The high capacity transportation planning work must be closely coordinated with the state route number 520 bridge replacement and HOV project's environmental planning process, and must be completed within the current funding for the project. A draft plan must be submitted to the governor and the joint transportation committee by October 1, 2007. A final plan must be submitted to the governor and the joint transportation committee by December 2008."



# **Requirements for New Tolling Authority**

# RCW 47.56.820

"(1) Unless otherwise delegated, only the legislature may authorize the imposition of tolls on eligible toll facilities. (2) All revenue from an eligible toll facility must be used only to construct, improve, preserve, maintain, manage, or operate the eligible toll facility on or in which the revenue is collected. Expenditures of toll revenues are subject to appropriation and must be made only: (a) To cover the operating costs of the eligible toll facility, including necessary maintenance, preservation, administration, and toll enforcement by public law enforcement within the boundaries of the facility; (b) To meet obligations for the repayment of debt and interest on the eligible toll facilities, and any other associated financing costs including, but not limited to, required reserves and insurance; (c) To meet any other obligations to provide funding contributions for any projects or operations on the eligible toll facilities; (d) To provide for the operations of conveyances of people or goods; or (e) For any other improvements to the eligible toll facilities."

# **Requirements for Use of Bonds**

# ESHB 2211 - Section 2 (3) (i)

"(i) The issuance of general obligation bonds first payable from toll revenue and then excise taxes on motor vehicle and special fuels pledged for the payment of those bonds in the amount necessary to fund the replacement state route number 520 floating bridge and necessary landings, subject to subsection (4) of this section."



# III. Design Recommendations and Costs

# A. Developing Options A+ and M

In 2008, under the direction of ESSB 6099, WSDOT supported a mediation process to determine interchange options for the Montlake area. Through this process, community representatives developed three west side interchange options known as Options A, K, and L. All of these options, each with sub-options, are currently under analysis in the I-5 to Medina Bridge Replacement and HOV project's SDEIS.

The Workgroup and WSDOT staff worked with the proponents of Options A, K, and L from July through November 2009 to develop the interchange option that best met the goals of the communities and the goals set forth by ESHB 2211. Proponents of Options A and L combined the various design elements to develop Option A+. The proponents of Option K refined design elements that resulted in the development of Option M. Below is a summary of how the Workgroup and WSDOT worked with the proponent groups to develop and refine these options.

# Option A+

The Option A and L proponents developed Option A+ to meet the goals set forth by ESHB 2211. At the September 22, 2009 meeting, the Workgroup invited the environmental resource and permitting agencies to present feedback on the SDEIS Options A, K, and L. The proponents incorporated the agency feedback that stated a constant rise profile is more desirable and more likely to receive permits than the other profiles under consideration. The US Army Corps of Engineers noted that of the three options analyzed in the SDEIS, Option A would most likely be the least environmentally damaging practicable alternative.

The estimated cost of Option A, released in November 2008, ranged from \$4.526 billion to \$4.802 billion. To meet the \$4.65 billion cost cap set by the legislature in 2009, proponents reduced costs by refining the design of the Portage Bay Bridge, the Lake Washington Boulevard ramp configuration, and the west approach bridge and Foster Island connections to the Arboretum. The cost estimate was not derived using the full cost estimation validation process (CEVP).

Option A+ differs from Option A in the following ways:

- The specific false arch bridge type is removed and shorter span lengths are proposed for the
   Portage Bay Bridge while maintaining aesthetic treatments to be defined in a design competition.
- Addition of a pedestrian connection under SR 520 at Foster Island.
- Inclusion of ramp connections to Lake Washington Boulevard to and from the Eastside only (this
  was a sub-option in Option A)
- Includes enhanced transit connectivity by providing an eastbound HOV direct-access ramp from the Montlake Boulevard interchange and removes the flyover ramp in the Arboretum vicinity.
- Provides for gravity flow stormwater treatment by using a constant slope profile to the west high rise from the Montlake shoreline, which is the same profile as the SDEIS Option L.

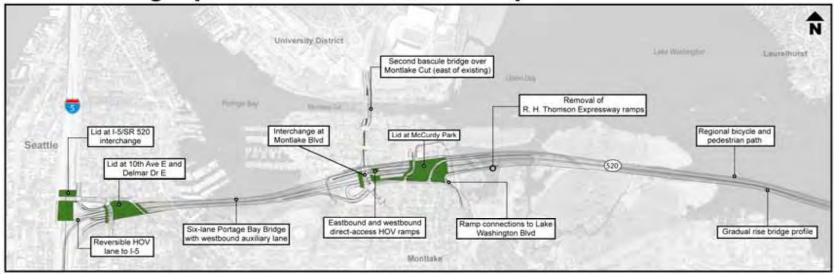


Summary of Meetings	with Option A+ Coalition	1	1
Date	Meeting	Location	Discussion
September 15, 2009	Westside Subgroup	Seattle	Proponents of Option A presented Option A to the Westside Subgroup highlighting it as a transit friendly, environmentally sensitive, and affordable option.
September 22, 2009	Workgroup	Seattle	Proponents of Option A presented Option A to the Workgroup highlighting it as a transit friendly, environmentally sensitive, and affordable option.
September 30, 2009	Technical Coordination with WSDOT staff #1	Seattle	Proponents of Option A and L met with WSDOT staff to discuss design and cost modifications to Option A.
October 8, 2009	Westside Subgroup	Seattle	Proponents of Option A and Option L jointly presented Option A+ to the Westside Subgroup.
November 5, 2009	Working Session	Seattle	WSDOT presented a preliminary cost analysis provided by the independent cost review panel. Chair of independent Cost ERP reviewed cost analysis of the A+ and M options.
November 10, 2009	Westside Subgroup	Seattle	Subgroup members provided preliminary observations of Option A+.
November 12, 2009	Technical Coordination with WSDOT staff #2	Seattle	Proponents of Option A+ met with WSDOT staff, King County Metro, and Sound Transit representatives to discuss transit operations and cost reductions. Outstanding design issues included the removal of the Lake Washington Boulevard ramps.
November 17, 2009	Workgroup	Seattle	The Workgroup recommended Option A+ as a draft recommendation for public comment.
December 8, 2009	Workgroup	Seattle	The Workgroup recommends Option A+ as a final recommendation to be submitted to Gov. Gregoire and Washington State Legislature.





# Westside design option draft recommendation: Option A+



# Total project cost, I-5 to floating bridge: \$2.027B to \$2.127B. Total program cost: \$4.531B to \$4.631B.

The upcoming SR 520, I-5 to Medina: Bridge Replacement and HOV Project Supplemental Draft Environmental Impact Statement (SDEIS) analyzes three westside design options, A, K and L, each with sub-options. The Option A+ recommendation is comprised of Option A with specific sub-options and is covered in the SDEIS.

Design features include: (from west to east)

- A six-lane corridor in a 4 + 2 configuration with two general-purpose lanes and one HOV lane in each direction.
- A reversible HOV and transit lane at the I-5 and SR 520 interchange.
- Lids over I-5 at E. Roanoke Street, over SR 520 between 10th Avenue E. and Delmar Drive E. and over SR 520 at McCurdy Park.
- A six-lane Portage Bay Bridge and westbound auxiliary lane connecting Montlake Boulevard E. with northbound I-5.

- An interchange at Montlake Boulevard E. similar to today's configuration that includes.
  - HOV and transit direct-access ramp at Montlake Boulevard E. to and from the Eastside.
  - · Removal of the existing Montlake Freeway Station.
- A new second bascule bridge over the Montlake Cut east of the existing bascule bridge.
- Provides for three northbound and three southbound lanes on Montlake Boulevard between SR 520 and NE Pacific Street.
- Ramp connections to Lake Washington Boulevard to the northwest of the existing ramps that replace the function of today's Lake Washington Boulevard ramps.
- Removal of the R.H. Thomson expressway ramps near the Arboretum.
- A gradual rise bridge profile from the Montlake shoreline to the west highrise of the floating bridge.
- A navigation passage at the west highrise of 40 feet.
- · Regional bicycle and pedestrian path.

Note: Above are preliminary cost estimates. This option has not been reviewed through a CEVP process.

November 19, 2009



# **Option M**

Option K supporters developed Option M to better meet the requirements of the resource and permitting agencies and to reduce costs. At the September 22, 2009 meeting, the US Army Corps of Engineers stated that permitting Option K was unlikely. This is due to the large amount of in-water fill required for the permanent interchange configuration when there is a reasonable and feasible alternative with significantly less in-water fill.

In addition to the permitting concerns, cost estimates released in November 2008 estimated the cost for Option K from \$6.574 billion to \$6.672 billion nearly \$2 billion over the \$4.65 billion cost cap set by the legislature. In an effort to reduce costs, proponents focused on the tunnel construction method, the width of the freeway interchange as it extended into the Arboretum, and the Foster Island land bridge/pedestrian connection.

Option M provides a savings of approximately \$700 million based on a conceptual layout of the option compared with Option K. This includes the new tunnel construction method (\$350 million in savings) and reconfiguration of the interchange ramps and Foster Island pedestrian connection (\$350 million in savings). This estimate does not capture the potential mitigation required for the alternate tunnel method. This estimate also was not derived using the full cost estimation validation process (CEVP).

Option M differs from Option K in the following ways:

# Tunnel construction method

- Option K included a sequential excavation tunnel as a method to excavate the ground without disturbing the Montlake Cut. Due to geotechnical investigation, the ground would need to be frozen for this method of tunneling.
- In Option M, the proponents proposed an immersed tube tunnel in order to save costs. The
  immersed tube tunnel would involve cut and cover dredging across the Montlake Cut in order to
  create a trench in which to place the tube.

# Reconfigures interchange ramps

- Option M removes the keyhole connection to the Arboretum and replaces it with ramp connections to Lake Washington Boulevard to allow access to and from the Eastside only, in a similar location to Option A+.
- Replaces the 24<sup>th</sup> Avenue East connection from Lake Washington Boulevard to the Museum of History and Industry area with a westbound off-ramp to Lake Washington Boulevard.
- The ramp connection to westbound SR 520 from the Arboretum is removed since this movement is not provided for today.
- To reduce cost and the overall environmental impacts, there are no direct-access HOV and transit ramps.
- Raises the SR 520 mainline profile to the same elevation as Lake Washington Boulevard at the new interchange in order to reduce wetland impacts.



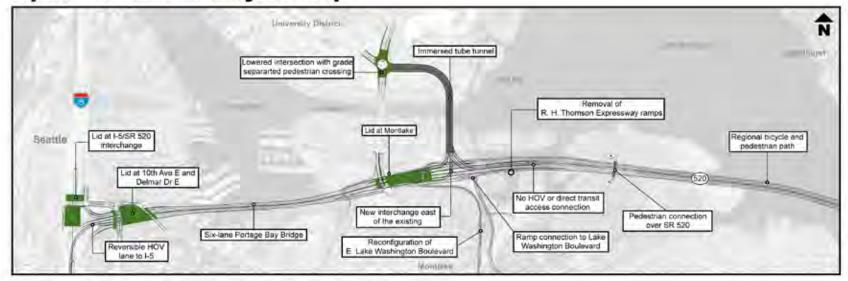
Date	Meeting	Location	Discussion
September 15, 2009	Westside Subgroup	Seattle	Coalition for Option K presented a "Hybrid Plan" to the Westside Subgroup in order to reduce costs and environmental impacts, improve mobility to the south, and reduce impacts to the Arboretum.
September 22, 2009	Workgroup	Seattle	Coalition for Alternative K presented a "Hybrid Plan" to the Workgroup with specific cost saving measures identified.
September 25, 2009	Technical Coordination with WSDOT staff #1	Seattle	Coalition for Alternative K met with WSDOT staff to discuss ways to reduce costs, environmental impacts, construction impacts improve north/south mobility, maintain transit/HOV access, and maintain six-lane Portage Bay Bridge.
October 1, 2009	Technical Coordination with WSDOT staff #2	Seattle	Coalition for Alternative K coordinated with WSDOT staff on plan to be presented at Oct. 8 Westside Subgroup meeting. The Hybrid Plan includes the removal of the boat section, modifications to the single point urban interchange, a ramp connection to Lake Washington Boulevard, no left turn from Lake Washington Boulevard ramps, an eastbound off-ramp to northbound Montlake movement will be routed into the tunnel and not on Montlake Boulevard, shifting a local access road, and a higher mainline profile at Foster Island.
October 8, 2009	Westside Subgroup	Seattle	Coalition for Alternative K presented an updated Hybrid Plan with associated design modifications and cost reductions to the Westside Subgroup.
October 15, 2009	Technical Coordination with WSDOT staff #3	Seattle	Coalition for Alternative K met with WSDOT staff to discuss further design modifications and cost reductions to the Hybrid Plan.
October 22, 2009	Technical Coordination with WSDOT staff #4	Seattle	Coalition for Alternative K met with WSDOT staff, requested to be called Coalition for Option M. Coalition discussed including Option M in the SDEIS, preliminary traffic operations, west navigation passage, west approach profile, and stormwater issues.
October 29, 2009	Technical Coordination with WSDOT staff #5	Seattle	Coalition for Option M met with WSDOT staff to discuss preliminary traffic operations, west navigation passage, west approach profile, and stormwater issues. Outstanding design issues include the number of lanes in the tunnel, the number of lanes on all the SR 520 ramps, the height of the west navigation passage, the height of the west approach bridge, the improvements necessary at the Montlake and Pacific intersection and north of the intersection, and the desired traffic operation goals.



Summary of Meetings with Option M Coalition							
Date	Meeting	Location	Discussion				
November 5, 2009	Working Session	Seattle	Per request of Coalition for Option M, WSDOT presented a preliminary cost analysis provided by the independent cost review panel. The chair of independent Cost ERP provided a review of the cost analysis of the A+ and M options.				
November 10, 2009	Westside Subgroup	Seattle	The Westside Subgroup provided preliminary observations of Option M.				
November 17, 2009	Workgroup	Seattle	The Workgroup discussed Option M in consideration of the draft recommendations report.				



# **Option M - Preliminary Concept**



# Total project cost, I-5 to floating bridge: \$3.358B Total program cost: \$5.862B.

### Features include:

- A six-lane corridor in a 4 + 2 configuration with two general-purpose lanes and one HOV lane in each direction except for the areas between the new Seattle interchange and the floating bridge where the corridor would be six general-purpose lanes (three in each direction) and no HOV lanes.
- A reversible HOV and transit lane at the I-5 and SR 520 interchange.
- Lids over I-5 at E. Roanoke Street, over SR 520 between 10th Avenue E, and Delmar Drive E, and at Montlake Boulevard.
- A six-lane Portage Bay Bridge.
- A modified single point urban interchange east of the existing to and from the new tunnel. Number of lanes on the ramps to be determined.
- Does not provide for an HOV or transit direct-access connection.
- · Removal of the existing Montlake Freeway Station.

- SR 520 mainline profile raised to the level of Lake Washington Boulevard at the interchange area.
- Ramp connection to Lake Washington Boulevard over SR 520.
- Lowered intersection at the Montlake Boulevard NE and NE Pacific Street intersection with grade-separated pedestrian crossings.
- Four or five lane immersed tube tunnel crossing under the Montlake Cut.
- · Removal of the R.H. Thomson expressway ramps near the Arboretum.
- Pedestrian connection over SR 520 at Foster Island.
- A navigation passage at the west high rise. Actual height to be determined.
- . Modifications to the configuration of E. Lake Washington Boulevard.
- · Profile is low and actual heights are to be determined.
- · Regional bicycle and pedestrian path.

Note: Above are preliminary cost estimates. This option has not been reviewed through a CEVP process.





# **B.** Independent Cost Expert Review Panel Executive Summary

# **Responsibility/Purpose of the Cost Review Panel**

The responsibility of the Cost Review Panel was to conduct a comprehensive evaluation of the SR 520 project cost estimate process, including review of the procedures used, level of accuracy, application of the CEVP process, risks that were considered, and the level of development of the design options. The Panel conducted its review in two phases. Phase I review included the mediated Options A, K, and L. The Phase II review focused on two modified options A+ and M (formerly K). The summary of findings from both phases follows below.

# Phase I Review: SDEIS Options A, K and L from Mediation

# **Findings**

- 1. The SR 520 team manages a strong, well-managed process with good rationale and easy retrieval of support material
- 2. While there are opportunities to adjust the estimate of some individual items to reduce their expected costs, these adjustments would not cause major changes in the total for any of the options. (See also item 6 below.)
- 3. Options A, K, and L are all at a level of development to appropriately apply the CEVP process. That is, the designs are sufficiently developed to evaluate and fairly compare the options.
- 4. The CEVP process has been fairly applied across options. Although CEVP is a valid way to compare costs and schedules for options, it is not necessarily the only basis for selecting a project alternative.
- 5. The Westside Cost Review Panel suggested the redistribution of some costs that had been assigned to the (SEM) tunnel. Those redistributed costs resulted in an improved ability to compare tunnel costs to similar tunnel costs elsewhere and also resulted in a modest overall cost reduction of the K option
- 6. The CCI (Construction Cost Index) may be too optimistic (too low): While WSDOT policy consistently uses the CCI projection of future inflation rates, the Westside Cost Review Panel is concerned that the CCI projection of a nearly level 1.7% to 1.9 % per year construction inflation rate for the next ten years may lower than what the actual inflation will be over the construction period.
- 7. Impact of modeled (probability & impact) risks is comparable across options but the Panel is concerned about un-modeled risks (which are still real!) e.g.
  - Impact of locally preferred alternative [selection] by Spring 2009—which did not occur
  - Availability of funding that matches the cash flow requirements of the project
  - Permitting
  - · 'Boat section'-construction, permitting, and mitigation
- 8. Decisions by the state and national resource agencies will have a substantial impact on the schedules and costs as well as viability of the Options
  - Permitting of Wetland fill and impacts: The Westside Cost Review Panel heard the US Army Corps of Engineers expressed serious concerns about the viability of Option K because it has more impacts on wetlands than Options A or L. The legal basis for the Corps concerns could render Option K unpermittable.



- Permitting of the low road profile: Several agencies the Corps, the National Marine
  Fisheries Service, and the Washington State Department of Ecology expressed concerns
  about the shading impacts created by lowering the road profile to place it close to the lake
  surface.
- Stormwater permitting: The Department of Ecology expressed concerns that stormwater collection and treatment will be difficult and perhaps unreliable if the road profile is flat. They would prefer a road profile that slopes from the water back toward the land, allowing stormwater to flow by gravity to a land-based pollution control system.

# Phase II Review: Options A+ and M

# Introduction

Additional concept refinements by Option A and Option K support groups have changed overall costs and risk profiles for both options.

Option A+ is essentially Option A with the addition of three Option A sub-options as established in the mediation process: an eastbound Lake Washington Boulevard on-ramp; a westbound Lake Washington Boulevard off-ramp; and an eastbound HOV direct access ramp at Montlake Boulevard.

Option K has been significantly modified and has become Option M. The major modifications include: replacing the SEM (Sequential Excavation Method) tunnel with an ITT (Immersed Tube Tunnel), elevating the grades through the tunnel section and the depressed SR 520 interchange sufficiently to eliminate the "boat section", and creating left hand on/off ramps from SR 520 mainline to the Montlake Cut section. Option M still requires substantial lengths of cut-and-cover tunnel each side of the water crossing. Because of the introduction of the new tunnel concept, the ITT, the Cost Review Panel specifically evaluated the constructability, risk, and costs associated with this concept.

# **Findings**

- By changing tunnel concepts and raising roadway grades to eliminate the "boat section", Option
  M trimmed nearly \$700 million from Option K expected costs, but the cost differential between
  Option A+ and M is still significant (approximately \$1.2 billion).
- · Option A+ still fits within the cost range for Option A (base costs plus sub-options).
- Options A+ and M have comparable expected costs except for the Montlake Interchange segment.
   The primary cost difference between A+ and M results from differences in complexity of construction as well as the volume of materials consumed or excavated in the construction of the options. See the enclosed table for highlights of the cost differences.
- By eliminated the "boat section", Option M has significantly reduced one element of risk related to permitting, but there remain significant risks related to construction permits for the ITT in the Montlake Cut.
- Costs for Option M in the Montlake section divide into approximate thirds. One-third of the
  expected cost is for tunnels, one-third is for the depressed interchange, and one-third includes a
  variety of cost items such as right-of-way purchase, the construction of miscellaneous
  components like the Pacific/Montlake Lid, and engineering development costs.
- Although the A+ and M options have only been developed to approximately 10% of final
  engineering and unknowns remain, the Westside Cost Review Panel is confident that major costs
  have been appropriately accounted for. Given that Option M represents considerably more



construction volume and complexity than Option A+, we do not see a way to materially reduce the \$1.2 billion cost differential between the two options.

- While there are operational differences between Options A+ and M, the overall traffic performance of both options on the mainline is similar.
- Were Option M to be included in the environmental process, it would likely delay the Supplemental Draft EIS (SDEIS) by 6 months. The final Record of Decision (ROD) would likely be delayed by 12–24 months.

# Highlights of Cost Differential between Options A+ and M at Montlake

Option Comparisons in the Montlai		the second second second second
Cost Components	Option A+ Costs (\$M)	Option M Costs (\$M)
Construction Cost Components		
Interchange	2 1	115
Structures (lids, walls, bridges, etc.)	\$104	\$442
Miscellaneous Highway Construction	\$110	\$154
Subtotal for Interchange Construction	\$214	\$596
Montlake Cut Crossing	***	
Bascule Bridge (244 ft)	\$81	
Cut-and-Cover Tunnels (1575 ft)		\$452
Immersed Tube Tunnel (350 ft)		\$102
Subtotal for Tunnel Construction		\$5\$4
Other Highway Construction		
Structures (Ilds, walls, etc.)		\$39
UW Parking Allowance		\$126
Misc Highway/Roadway Components	\$28	\$89
Subtotal for Other Highway Construction	\$28	\$254
Subtotal Construction for Montlake Crossing	\$109	\$808
Total Estimated Construction Cost	\$323	\$140
Right-of-Way, Mitigation, and Engineering	\$125	\$39
Total Estimated Segment Cost	\$448	\$1800

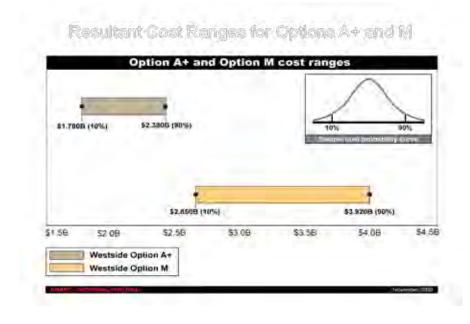
Key observations from the table include:

- The tunnel across the Montlake Cut is composed of two tunnel types, an ITT with "Cut-and-Cover" tunnels at each end. The combined tunnel cost (including inflation and risk) accounts for slightly less than 1/3 (\$554 million) of the \$1.8 billion cost of the Montlake segment for Option M.
  - The cut-and-cover tunnel sections account for approximately 80% of the total tunnel costs through the Montlake Cut. While, whereas the ITT only accounts for 20%.
- The Montlake Interchange accounts for approximately 1/3 of the \$1.8 billion segment cost for Option M (\$596 million).
- Of the remaining \$650 million of \$1.8 billion cost for Option M, \$396 million includes right-of-way purchase and engineering development costs. Approximately \$254 million includes roadway work (not already accounted for), a lid at Pacific and Montlake, and work at the University of Washington.



- The Cost Review Panel conducted an independent evaluation of ITT construction costs. Our
  evaluation yielded base costs (before inflation and composite risk factor) that differed by less than
  1% from the base costs prepared by the SR 520 project team. The expected cost of the ITT is
  comparable with similar installations in the US.
- The Panel also compared expected costs for the cut-and-cover tunnel section of three project segments: Option M, Option K, and the Alaskan Way Viaduct. All three sections were of comparable length and carry comparable expected costs. On that basis, we believe that the cut-and-cover costs are fairly represented.

As noted earlier, the Cost Review Panel does not see a way to further reduce the cost of Option M by a substantial amount. Further, the Panel is concerned that given the range of probable costs for Option M, it is unlikely to fit within the legislatively established budget for the project. As shown in the figure below, the most likely cost projection for Option M carries a price tag of \$2.65 billion which exceeds the west side budget (\$2.15 billion) by \$500 million. This optimistic number only has a 10% probability of occurrence. In other words, it has a 90% probability of being exceeded.







# IV. Financial Strategy

The Workgroup spent several meetings discussing the financing options available to meet the \$4.65 billion funding target. They first discussed the current financial commitments for the program and the remaining funding gap. The commitments are summarized below:

# A. Current Financial Plan and Remaining Gap

SR 520 Bridge Replacement and HOV Program — Program Costs and Existing Funding

	FISCAL YEARS	AMOUNT
PROGRAM NEED		
Overall Program Cost	Thru FY 2031	\$4.65 B
Less: Deferred Payment of Sales Tax1		(\$0.30 B)
Program Cost during Construction Period	Thru FY 2017	\$4.35 B
CURRENTLY FUNDED: FLOATING BRIDGE & LAN	DINGS	
Floating Bridge & Landings	Thru FY 2017	\$2.11 B
Paid from Toll Bond Proceeds (SR 520 Account)		\$0.33 B
Paid from Federal Bond Proceeds (SR 520 Account)		\$0.66 B
Paid from All Other Funding Sources		\$1.23 B
Less: Deferred Payment of Sales Tax1		(\$0.11 B)
Program Cost during Construction Period		\$1.99 B
PROGRAM FUNDING GAP		\$2.36 B

<sup>&</sup>lt;sup>1</sup> Paid from toll revenues over fiscal years 2022-2031

### **B.** Financing Options Considered

Tables 1A and 1B were provided to the Workgroup to identify the sources and possible revenue generation that could be achieved using each source. These tables outline the feasible sources that were identified. The Workgroup also reviewed the tolling scenarios considered by the Legislature's Joint Transportation Committee and the ability of each scenario to fill the \$2.36 billion gap. Some tolling options could fill the entire gap without additional revenue. However, the Workgroup recommended that tolling beyond early SR 520 tolling and I-90 high occupancy lane tolling only be considered after other revenue sources were pursued.



TABLE 1A: SR 520 Bridge Replacement and HOV Program — Committed Funding Sources — FB&L

Fu	Funding Sources		Authorizing Entity	Actions Necessary to Implement	Assumptions & Comments	Funding Committed (\$ Millions)
	State: Motor Vehicle	State: Motor Vehicle Account  State  State  Funds already expended  Previously established contribution.				\$3 M
 	State: Nickel & TPA Packages State		State	Nickel funding already expended. TPA funding partially expended; no action required for remaining commitment.  Amounts established in 2003 and 2005, remaining funding provide in the 2009/11 Transportation Budget.		\$551 M
State & Federal	(CD 520 Asserts) Federal			None required for current commitment	Bond proceeds portion of the "Risk Pool" Federal funding Financing Assumptions: Triple pledge "GO" bonds; Coverage = 1.0x 6.0% interest rate Bond proceeds in FY 2013-16; Interest paid thru FY 2023	\$658 M
	Federal: Bridge Program & Risk Pool Remainder Federal		Federal	None required for current commitment		
	Federal: Other Future Funding		Federal	Funds already expended	Previously established contribution.	\$10 M
Tolling	SR 520	Scenario 7 Pay-As-You-Go Tolls		Established with ESHB 2211; none required for current commitment	Combination of toll revenues (pay-as-you-go) and toll bond proceeds Variable Toll Schedule, Single Point Tolling, HOV 3+/Transit Exempt Pre-completion tolling FY 2011-16; post-completion Fy 2017 forward PM Peak Period Tolls (2007 %s): Pre-completion = \$3.25; Post-completion = \$3.80	\$551 M
Tol	Account:	Account:  State  State		Financing Assumptions:  30 year triple pledge "GO" bonds; Coverage = 1.25x  6.0% interest rate (6.5% on zero coupon bonds)  Bond proceeds in FY 2011-13; Interest paid thru FY 2042	ψοσ τ τντ	
Regional & Local	No regional or local funding sources have been committed to the SR 520 Program.		N/A	N/A	N/A	N/A
	Total					\$1,999 M

NOTE: COMMITTED FUNDS ROUNDED TO THE NEAREST MILLION



TABLE 1B: SR 520 Bridge Replacement and HOV Program — Potential Funding Sources

Fu	unding Sources	Authorizing Entity	Actions Necessary to Implement	Assumptions & Comments	Funding Range (\$ Millions)  Low — High
eral	State: NEW	State	New legislation	JTC study looking at options, report due December 2009	N/A
& Federal	Federal: TIGER Grant	Federal	USDOT selection for funding	Grant proposal for \$300 million submitted in September 2009. Matching funds required. SR 520 Legislative WG recommends range of \$30-50 M.	\$30 M to \$50 M
State 8	Federal: NEW	Federal	New federal authorization bill and potentially annual appropriation(s) legislation	Viaduct rec'd earmarks totaling \$220 million. Average earmark in last authorization was \$3.7million. Reauthorization like in 2010 or 2011. Assume high is similar earmark goal as Viaduct	\$5 M to \$220 M
	Scenario 7 Tolls: <u>Uncommitted</u> Toll Funding Potential INCREMENT	State	Amend ESHB 2211, section 2, to allow funds for use the Eastside and West Side projects	Unused toll funding from Scenario 7 beyond what has been allocated in the SR 520 Account; same tolling and financing assumption apply as committed Scenario 7 toll funding.	\$400 M to \$500 M
	Higher SR 520 Tolls INCREMENT	State	Commission to set toll rates; Legislature to appropriate expenditure authority	Pre-completion tolling FY 2011-16; post-completion FY 2017 forward.  PM Peak Period Tolls (2007 \$s): Pre-completion = \$3.80; Post-completion = \$5.35  Variable toll schedule; single point tolling at bridge mid-span  HOV 3+ / transit exemption maintained	\$0 M to \$220 M
Tolling	SR 520 Segment Tolling INCREMENT	State	Commission to set toll rates; Legislature to appropriate expenditure authority	SR 520 tolling begins in FY 2011.     Short trips on either side of bridge tolled beginning in FY 2017.     PM Peak Segment Toll (2007 \$s) = \$0.80	\$0 M to \$75 M
	I-90 Express Toll Lanes INCREMENT	State / Federal	New legislation and federal approval	HOT lanes on I-90 open in FY 2017.     2 HOT/Express Toll Lanes with dynamic pricing & 2 GP lanes each way     1 HOT between I-405 & Issaquah     Max I-90 toll (2007 \$) = \$0.95 per mile     Some toll funding needed for I-90 lane improvements & toll equipment	\$0 M to \$250 M
	I-90 Bridge Tolling INCREMENT	State / Federal	New legislation and federal approval	I-90 tolling begins FY 2017. Sost-completion tolling only on I-90 I-90 PM Peak Period Toll (2007 \$s): Post-completion (FY 2017-46): \$3.25 Variable Toll Schedule; HOV/Transit Exempt; tolling west of Mercer Island	\$0 M to \$1,570 M
	TBD Vehicle License Fee: NEW  Cities / wide does NOT require v approval; \$21-\$100 fee r		Up to \$20 annual fee jurisdiction- wide does NOT require voter approval; \$21-\$100 fee requires voter approval (jurisdiction-wide or subset)	Cities: Seattle, Bellevue, Redmond, Kirkland, Medina, Clyde Hill, Hunts Point and Yarrow Point  S20 VLF = \$12.6 M per year; \$100 VLF = \$63.2 per year  1:12 Bonding Ratio  Funding available as early as FY 2012	\$150 M to \$750 M
& Local	TBD Sales & Use Tax: NEW	Cities / King County	Up to 0.2% sales and use tax (currently limited to 10 years); requires voter approval	Cities: Seattle, Bellevue, Redmond, Kirkland, Medina, Clyde Hill, Hunts Point and Yarrow Point Sound Transit's sales tax revenue forecast thru 2040 is down 5.3% for 2009 The recession & projections for recovery = uncertain forecasts	N/A
Regional	TBD Property Tax: NEW	Cities / King County	Property tax as excess levy for capital, or a 1 year excess levy;requires voter approval	Cities: Seattle, Bellevue, Redmond, Kirkland, Medina, Clyde Hill, Hunts Point and Yarrow Point  So.05 / \$1000 = \$8.1M; \$0.13 / \$1000 = \$22.7 M  1:12 Bonding Ratio  Funding available as early as FY 2012	\$100 M to \$270 M
	TBD Comm & Industrial Impact Fee: NEW	Cities / King County	Impact fee jurisdiction-wide; voter approval NOT required	This revenue source has not yet been used for a TBD. Calculation would be based on future development; not a very predictable revenue source.	N/A
	Motor Vehicle Excise Tax (MVET): NEW	King County	Voter approval to form a King Count Regional Transportation Investment District (RTID)	0.1% annual tax based value of registered vehicles in King County     Assumed to start in FY 2012     1:12 Bonding Ratio	\$155 M to \$185 M

NOTE: SOURCES OF FUNDS ARE NOT NECESSARILY ADDITIVE; FUNDING RANGES BASED ON REVENUE POTENTIAL, NOT FINANCING ASSUMPTIONS





# SR 520 Bridge Replacement & HOV Program — Toll Scenarios Analyzed

Scenano	Strategy / Description	Tolling	Variable Toll Range (20075) Toll Collecti		ection Points' HOV Toll		comptions <sup>1</sup>	Fmanulai	
acellaila		Phase/Dates	SR 520	1-90	SR 520	1-90	SR 520	1-90	Capacity
SR 520 C	General Purpose Lane Tolling Only								
7	Toll only SR 520 during pre-completion at	Pre-Completion: FY 2011-16	\$0.75 to \$3.25		Bridge		None		•
	lower toll rates and during post- completion at medium toll rates.	Post-Completion: FY 2017 forward	\$0.75 to \$3.80		Bridge		HOV3+		
- Aug	Toll only SR 520 during pre-completion at	Pre-Completion: FY 2011-16	\$1.50 to \$3.80		Bridge*		None & Transit pays		•
6*	medium toll rates and during post- completion at highest toll rates tested.	Post-Completion: FY 2017 forward	\$0.95 to \$5.35		Bridge*		None & Transit pays		•
	Toll only SR 520 during pre-completion at	Pre-Completion: FY 2011-16	\$1.50 to \$3.80		Bridge'		None		
6.1*	medium toll rates and during post- completion at highest toll rates tested.	Post-Completion: FY 2017 forward	\$0.95 to \$5.35		Bridge*		HOV 3+		•
-	Toll only SR 520 during post-completion phase at medium toll rates.								0
1		Post-Completion: FY 2017 forward	\$0.75 to \$3.80		Bridge		HOV3+		
2	Toll only SR 520 during pre- and post- completion phases at lowest toll rates tested.	Pre-Completion: FY 2011-16	\$1.00 to \$2.95		Bridge		None		0
2		Post-Completion: FY 2017 forward	\$1,00 to \$2.95		Bridge		HOV3+		
0	Toll only SR 520 during post-completion								
5	at a fixed/flat toll rate.	Post-Completion: FY 2017 forward	Fixed/Flat Toll = \$1.70		Bridge		HOV3+		
R 520 C	eneral Purpose Lane Tolling + Dual	I-90 Express Toll Lanes (FY 201)	7 forward)						*
45%	Toll SR 520 during pre-completion at medium toll rates, post-completion at	Pre-Completion SR 520 only: FY 2011-16	\$1.50 to \$3.80		Bridge		None		
10*	highest toll rates tested; add post- completion HOT lanes on I-90.	Post-Completion on Both Bridges: FY 2017 forward	\$0.95 to \$5.35	HOT Lanes / Dynamic Tolls	Bridge / Segments	East / West of Mercer Island	HOV3+	HOV3+	0
de m	Toll SR 520 during pre-completion at lower toll rates, post-completion at	Pre-Completion SR 520 only: FY 2011-16	\$0.75 to \$3.25		Bridge		None		•
15**	medium toll rates; add post-completion HOT lanes on I-90.	Post-Completion on Both Bridges: FY 2017 forward	\$0.75 to \$3.80	HOT Lanes / Dynamic Tolls	Bridge	East / West of Mercer Island	HOV3+	HOV3+	9

Assumes variable-rate tolling, where tolls vary by time of day according to a fixed schedule, except as noted in Scenario 5, which tests fixed-rate (flat) tolling.

<sup>™</sup> New scenario as of November 2009



NOTES:

On SR 520, segment tolls apply to short trips on corridors east and west of the main bridgespan; on I-90, half of toll charged on west side of Mercer Island, and half charged on east side of Mercer Island.

Transit vehicles are assumed to exempt except in Scenario 6'.

Ability to meet the \$4.65 B SR 520 program cost based on existing non-toll funding; note that scenarios with I-90 tolls would entail additional capital costs for I-90 toll collection equipment and improvements.

O = more than \$1.5 B short; O = \$1.0 to 1.5 B short; O = \$0.5 to 1.0 B short; O = less than \$0.5 B short; O = fully funds \$4.65 B

Modified to reflect current assumptions regarding start dates, toll collection points and/or exemptions.

# SR 520 Bridge Replacement & HOV Program — Toll Scenarios Analyzed

Scenario	Strategy / Description	Tolling	ing Variable Toll Range (2007\$) Toll Collection		Toll Collection Points		xemptions 1	Financial	
		Phase/Dates	SR 520	<i>I</i> -90	SR 520	1-90	SR 520	1-90	Capacity <sup>4</sup>
R 520 +	I-90 General Purpose Lane Tolling								
424	Toll SR 520 and I-90 during pre- and post-	Pre-Completion SR 520: FY 2011-16 & I-90: FY 2014-16*	\$0.75 to \$3.25	\$0.75 to \$3.25	Bridge	Bridge	None	HOV 3+	0
13*	completion at lower toll rates; I-90 pre- completion tolling begins FY 2014.	Post-Completion on Both Bridges: FY 2017 forward	\$0.75 to \$3.25	\$0,75 to \$3.25	Bridge	Bridge	HOV 3+	HOV 3+	1.2
	Toll SR 520 and I-90 during pre- completion at lower toll rates and post-	Pre-Completion SR 520; FY 2011-16 & I-90; FY 2014-16	\$0.75 to \$3.25	\$0.75 to \$3.25	Bridge	Bridge	None	HOV 2+	1.E
14**	completion at medium toll rates; I-90 pre- completion tolling begins FY 2014.	Post-Completion on Both Bridges: FY 2017 forward	\$0.75 to \$3.80	\$0.75 to \$3.80	Bridge	Bridge	HOV 3+	HOV 3+	CX
	Toll SR 520 and I-90 during pre- completion at medium toll rates, and	Pre-Completion on Both Bridges: FY 2011-16	\$1,50 to \$3,80	\$1,50 to \$3,90	Bridge	Bridge	None	HOV 2+	
11*	during post-completion at highest toll rates tested.	Post-Completion on Both Bridges: FY 2017 forward	\$0.95 to \$5.35	\$0.95 to \$5.35	Bridge	Bridge	HOV3+	HOV 3+	•
12	Toll SR 520 during post-completion at lower toll rates and during post-completion at higher tolls; toll I-90 during post-completion at lower toll rates.	Pre-Completion SR 520 only: FY 2011-16	\$0.75 to \$3.25		Bridge		None		
		Post-Completion on Both Bridges: FY 2017 forward	\$0.75 to \$4.20	\$0.75 to \$2.80	Bridge	Bridge	HOV 3+	HOV 3+	•
A. a.	Toll only SR 520 during pre-completion at	Pre-Completion SR 520 only: FY 2011-16	\$0.75 to \$3.25		Bridge		None		
4*	lower toll rates; add I-90 folling during post- completion at lower toll rates.	Post-Completion on Both Bridges: FY 2017 forward	\$0.75 to \$3.25	\$0.75 to \$3.25	Bridge	Bridge	HOV 3+	HOV 3+	0
3	Toll SR 520 and I-90 only during post-								
3	completion phase at lower toll rates.	Post-Completion on Both Bridges: FY 2017 forward	\$0.75 to \$3.25	\$0.75 to \$3.25	Bridge / Segments	East / West of Mercer Island	HOV 3+	HOV 3+	9
	Toll SR 520 and I-90 only during post- completion, with higher tolls on SR 520								0
8	and lower tolls on I-90,	Post-Completion on Both Bridges: FY 2017 forward	\$0.75 to \$4.20	\$0.75 to \$2.80	Bridge	Bridge	HOV 3+	HOV 3+	0
	Toll SR 520 and I-90 during pre- and post-	Pre-Completion on Both Bridges: FY 2011-16	\$1.00 to \$2.95	\$1.00 to \$2.95	Bridge	Bridge	None	HOV 2+	0
9	completion at lowest toll rates tested.	Post-Completion on Both Bridges: FY 2017 forward	\$1.00 to \$2.95	\$1,00 to \$2,95	Bridge	Bridge	HOV 3+	HOV 3+	•

Assumes variable-rate folling, where folls vary by time of day according to a fixed schedule, except as noted in Scenario 5, which tests fixed-rate (flat) folling:



On SR 520, segment tolls apply to short trips on corridors east and west of the main bridgespan, on i-90, half of toll charged on west side of Mercer Island, and half charged on east side of Mercer Island.

Transit vehicles are assumed to exempt except in Scenario 61.

Ability to meet the \$4.65 B SR 520 program cost based on existing non-foll funding; note that scenarios with I-90 tolls would entail additional capital costs for I-90 toll collection equipment and improvements.

O = more than \$1.5 B short; O = \$1.0 to 1.5 B short; O = \$0.5 to 1.0 B short; O = \$0

<sup>\*</sup> Modified to reflect current assumptions regarding start dates, toll collection points and/or exemptions.

<sup>&</sup>quot; New scenario as of November 2009

# V. Public Outreach

The public was provided many opportunities to provide comment to the Workgroup throughout the process. Below is a summary of the public opportunities as well as a summary of the feedback the Workgroup received on their draft recommendations.

# A. Public Outreach Opportunities

- · All Workgroup, Westside Subgroup and Working Session meetings were open to the public.
- Several meetings were broadcast by TV-W or the Seattle Channel.
- E-mail notifications were sent prior to all meetings using the SR 520 program and Workgroup public e-mail list (3800 e-mail addresses), as well as a list of key jurisdictional, regulatory and legislative individuals.
- Media advisories were sent prior to all meetings.
- Development and maintenance of the Legislative Workgroup Web site, including access to all materials presented during the meetings.
- Set-up and maintenance of a Workgroup phone number and e-mail address to accept comments.
- Open Community Forum was held on the eastside to provide the public with information on the process and information available mid-way through the process.

### B. Draft Recommendations Outreach

The Workgroup hosted a Town Hall meeting on November 24, 2009 that provided the public an opportunity to review information developed during the process and specifically comment on the Draft Recommendations. There were 115 people who attended the meeting and 28 individuals gave verbal comments. In addition to the public meeting the Workgroup also gained input from:

- On-line comment form at the Workgorup Web site.
- · Seattle City Council's Committee of the Whole meeting held on November 24, 2009.

# C. Summary of Public Outreach Comments

The comments were reviewed and categorized into a simple database. All of the verbatim information is available in the Appendix. In summary, a total of 479 individuals provide public comment during the

draft recommendations comment period from November 20 – December  $\mathbf{4}^{\text{th}}$ .

These included:

- 71 people provided oral comments at the Workgroup Town Hall and the Seattle City Council's Committee of the Whole meetings.
- 377 individuals completed the online comment form.
- 31 people submitted handwritten or e-mailed comments through the Workgroup e-mail.





The comments received were distributed over a wide area with the largest concentration from the Montlake zip code totaling 217 individual responses.

### **Comments on Westside A+ Design Recommendation**

A total of 427 comments were received related to the design. They fell into three general categories below. Some excerpts from some of the comments are included to give a sampling of the types of comments that were received.

### Opposition to Option A+ (291 comments)

Neighborhood impacts – noise, proximity of the new bridge to private properties, visual impacts and aesthetics

"Our homes, our livelihood, our neighborhood livability must be of the utmost priority in the selection of your final plan."

### Traffic and mobility impacts

"It further splits the Montlake neighborhood, ...Adding a second bridge next to the existing Montlake Bridge will destroy housing and forever change the demeanor of a wonderful family neighborhood."

"reduces values in the Montlake area due to noise and obstruction"

Impacts of a ramp connections to Lake Washington Boulevard

"Please avoid adding ramps to Lake Washington Boulevard and take out the existing ones . . . return this historical park road back to its original intent"

"Traffic should be put on Montlake Blvd. and 23 Avenue, a city street where it belongs"

Some comments mentioned the preference for other Options. Of the 66 who commented, 45 indicated a preference for Option M.

### **Support for Option A+ (88 comments)**

#### Cost

"Option A+ has best design, and gets the job done within reasonable cost."

### Transit/mobility

"This option...coordinates well with the City of Seattle's objectives to encourage more people to use transit and HOV as a mode of travel."

### **Environmental Impacts**

"It seems to me that all the tunnel options are destructive of the Arboretum."

### Support for A+ but prefer no Lake Washington Boulevard Ramps

"Generally, I we agree with the A+ Option and reject categorically the exorbitant environmental and financial costs of the other options listed. Nonetheless we have reservations about the new Arboretum ramps to replace the Ramps to Nowhere."

### **No Preference Identified (57 comments)**

- Consider eight or more lanes to accommodate future population growth
- Select an option that will accommodate future light rail
- Keep the Montlake Freeway Transit Stop in the new design



### **Comments on Financing Strategies Recommendation**

A total of 257 comments were received related to the Workgroup's financing recommendations. The comments primarily related to tolling with a few other remarks. The majority (143 comments) supported using additional tolling options to finance the new SR 520 corridor. The themes identified that tolling encourages increased transit use and improves mobility; it is a fair method to increase revenues; and it is a realistic and reliable solution. These respondents have different opinions about what to charge and when to enact tolling on additional roads and under what circumstances. However, they agree on the solution of additional tolling to address the funding gap. Those opposed to tolling cite that it is unfair and that taxes should be the primary way to fund transportation improvements.

### Tolling (188 comments)

- · Consider additional Tolling
  - "I think you should go forward with tolling of both routes fully and right away"
  - "The only way for the cross-lake transportation system to properly work is to toll both 520 and I-90"
  - "Toll 520 and I-90! Those who use these roads should pay for 100% of the funding gap"
  - "Tolling on 520 and I-90. Whatever closes the gap fastest so the work can be started"
- Do not consider Tolling (45 comments)
  - "Tolling I-90 to pay for 520 is dubious in my mind"
  - "I would rather see a gas tax added. This would encourage people to use less fuel and move to mass transit"

### Other remarks

- Support for pursuing maximum state and federal funding opportunities
- The vulnerable section of the bridge should be the only segment replaced until future funds become available to pay for the project.

### **Other Comments for Workgroup consideration**

A total of 226 comments were received in this section. Nearly half (106 comments) focused on moving the project forward. Respondents noted the time already invested in the SR 520 program and the need to address the safety issues. Many comments were a summary of remarks already made related to the Design and Financing recommendations. However, while respondents want a decision made to improve the safety and traffic conditions of the corridor, there were varying responses as to what that design decision should be.

"Let's get this project going. Seattle has now been declared to have the worst traffic in the nation"

"I urge you to get this project moving along...We need mobility in this region...We need the project to continue moving forward"



"Please consider better options to mitigate traffic around the exit and entrance ramps of 520 into neighborhoods"

"Build only what you can afford to build with the money available"

"Replacement of 520 is predicated on safety first and foremost. Fund that with presently available money and retrofit the existing bridge"

# D. Jurisdictional and Agency Letters Received

The following are individual letters that were received related to the Workgroup recommendations.





December 4, 2009

Members of the SR 520 Legislative Work Group:

We understand that in accordance with ESHB 2211, you have arrived at a set of recommendations related to the financing and west side design of the SR 520 Bridge Replacement and HOV Project. On November 24, the City Council was briefed by WSDOT staff on your review process and findings. In conjunction with the briefing, the Council listened to public comment from hundreds of individuals later that morning. After many years of deliberating over the future of the SR 520 corridor, we share your interest in arriving at a preferred design alternative and financing model that will move this project forward expeditiously.

In the coming weeks, the City of Seattle will thoroughly review the Work Group's recommendations and compare them to the Council's preferences as stated in previously passed resolutions. It is our intent to provide the Governor and State Legislature with our perspective on your work as well as the progress made in the last several years by WSDOT and the impacted communities in Seattle. The City has on several previous occasions articulated financing and design guidance to the State with regard to the SR 520 project. We will be reviewing your recommendations in the context of these prior policy positions.

As you are aware, the City is currently in a period of transition. With Mayor-elect Mike McGinn and Councilmembers-elect Sally Bagshaw and Mike O'Brien taking office in early January, we believe it is appropriate and necessary to engage these newly elected officials on the SR 520 project before issuing a statement on the Work Group's recommendations. Assessing the ongoing concerns being voiced by community members from neighborhoods adjacent to the SR 520 corridor will also take us beyond your final Work Group meeting on December 8. We intend to provide comments and recommendations early in the 2010 Legislative Session.

City Hall, 600 Fourth Avenue, Floor 2, PO Box 34025, Seattle, Washington 98124-4025 (206) 684-8888 Fax: (206) 684-8587 TTY: (206) 233-0025 http://www.cityofseattle.gov/council

An EEO employer. Accommodations for people with disabilities provided upon request.



### Page 2

Thank you for taking time to review the west side design alternatives for the SR 520 project. This is a critical piece of transportation infrastructure not only for our region but the entire state. We look forward to discussing this project with you and your colleagues in the State Legislature in the weeks and months ahead.

Sincerely,

Council President Richard Conlin

Councilmember Tim Burgess

Council nember Joyn Godden

Councilmember Nick Licata

Councilmember Tom Rasmussen

Councilmember Jan Drago Chair, Transportation Committee

Councilmember Sally J. Clark

Councilmember Bruce Harrell

Councilment per Richard J. McIver

600 Fourth Avenue, Floor 2, PO Box 34025, Seattle, Washington 98124-4025 (206) 684-8888 Fax: (206) 684-8587 TTY: (206) 233-0025

Internet Address: <a href="http://www.cityofseattle.gov/council">http://www.cityofseattle.gov/council</a>
An EEO employer. Accommodations for people with disabilities provided upon request.



# **City of Yarrow Point**



November 24, 2009

The Honorable Rodney Tom, Co-Chair The Honorable Scott White, Co-Chair SR 520 Legislative Work Group 600 Stewart Street, Suite 520 Seattle, WA 98101

Attn: Ms. Barb Gilliland, Work Group Administrator

Re: Support for a west-side design option for replacement of the SR 520 Bridge that keeps the project on schedule and within budget, ensures safety, and moves forward on Eastside projects

Dear Senator Tom and Representative White:

We are writing to you as Mayors of Eastside cities that will be significantly impacted by the decisions made by the SR 520 Legislative Work Group and the State of Washington for replacing the bridge and rebuilding the SR 520 corridor. We believe this project must be viable and affordable, and provide for the safety and mobility of the residents, employees, freight-haulers and transit users that depend on a well-functioning SR 520 corridor.

The following key principles reflect our priorities for the SR 520 Bridge Replacement and Corridor Improvement Project:

- SR 520 is a vital corridor not only for our region but for the State of Washington. It has major safety, seismic and mobility deficiencies. The State cannot afford further delay in replacing the bridge and completing the corridor. Loss of the bridge would be devastating to the State's economy.
- The new bridge must be the six-lane configuration (four general purpose and two HOV) previously agreed to by the Legislature.
- The State needs to ensure completion of the SR 520 Bridge and corridor by 2016 which means
  moving forward in 2010 with the bridge and the Eastside transit and HOV projects.



 The State needs to make a decision on the west side design that can be constructed within the financial constraints of the project budget; the Legislature set a cap of \$4.65 billion for the SR 520 project and financing even that amount will be challenging.

In light of these key principles, we believe Option A+ is the only viable and affordable option for the west side design of the project. With this letter, we underscore our strong support for this option and the November 17 recommendation of the SR 520 Legislative Work Group for Option A+.

Sincerely,

Grant Degginger Mayor of Bellevue Hartin

George Martin Mayor of Clyde Hill Fred McConkey Mayor of Hunts Point.

James Lauinger Mayor of Kirkland Mark Nelson Mayor of Medina

John Marchione Mayor of Redmond

David Cooper

Mayor of Yarrow Point



# **King County Council Motion**



### KING COUNTY

1200 King County Courthouse 516 Third Avenue Seattle, WA 98104

### Signature Report

November 23, 2009

### Motion 13095

Proposed No. 2009-0610.2 Sponsors Hague, Gossett and Lambert 1 A MOTION expressing King County's support for a 2 preferred design of the State Route 520 bridge replacement 3 and high-occupancy vehicle program. WHEREAS, the State Route 520 bridge is a vital transportation corridor between 5 job centers and growing communities around Lake Washington, carrying about one 6 hundred fifty-five thousand people per day, and 8 WHEREAS, the State Route 520 bridge is heavily congested during morning and 9 afternoon commute times, carrying twice as many vehicles as it was originally planned 10 to, and 11 WHEREAS, the State Route 520 bridge was built in the early 1960s, without the 12 benefit of modern design and safety standards, and the structure's age and condition make 13 it vulnerable to seismic events or windstorms, and 14 WHEREAS, the state and the region have been studying the potential replacement 15 of the State Route 520 bridge for several years and have identified State Route 520 bridge 16 replacement and high-occupancy vehicle ("HOV") program options to replace the 17 existing floating bridge, enhance safety and provide transit and roadway improvements

Ţ



### Motion 13095

18	throughout the corridor, with a total cost capped at four billion six hundred fifty million
19	dollars, and
20	WHEREAS, the eastside transit and HOV project design components of the State
21	Route 520 bridge replacement and HOV program have been agreed upon and are ready to
22	move forward, and
23	WHEREAS, in 2009 the state Legislature created the State Route 520 Legislative
24	Workgroup to recommend a preferred westside design option to the Legislature by
25	December 2009, and
26	WHEREAS, five westside design options are currently under consideration by the
27	legislative workgroup, and
28	WHEREAS, the impact on transit operations of the westside design options
29	should be highlighted for the legislative workgroup's consideration, and
30	WHEREAS, King County Metro transit service will play a key role in
31	accommodating future growth and demand in the State Route 520 corridor, and this
32	service is crucial to making the new bridge and HOV program work for the communities
33	on both sides of the lake both now and in the future, and
34	WHEREAS, the state Legislature recently provided King County with the
35	authority to levy a property tax that would support expanded transit service in the State
36	Route 520 corridor as envisioned in the federal urban partnership, which will help meet
37	growing demand for transit service in the corridor. The metropolitan King County
38	council, as part of its 2010-2011 biennial transit budget deliberations, has levied this
39	property tax in a tax-neutral manner, and



### Motion 13095

40	WHEREAS, all of the westside design options include the removal of the
41	Montlake freeway bus station, which will adversely affect capacity through the corridor
42	unless an estimated three to five million dollars annually is provided to offset this loss,
43	and
44	WHEREAS, the King County department of transportation stated its preference,
45	at an October 8, 2009, State Route 520 Legislative workgroup meeting, for option A wi
46	specific suboptions as the best means of meeting the transit design needs, and
47	WHEREAS, the cost estimate for westside design option A with suboptions most
48	closely aligns with the total program cost identified by the state in comparison to all the
49	other design options, and
50	WHEREAS, it is in the county's best interests if the legislative workgroup
51	recommends an option that meets the needs of transit now so that the project can move
52	forward on schedule without further delay and allow for a final decision on westside
53	design options by the state Legislature in 2010, and
54	WHEREAS, the SR 520 Legislative Workgroup on November 17 recommended
55	that the A+ Hybrid Option be advanced for review in the supplemental draft
56	environmental impact statement, and
57	WHEREAS, the Eastside Transportation Partnership has expressed support for
58	this proposed motion and the A+ Hybrid Option;
59	NOW, THEREFORE, BE IT MOVED by the Council of King County:
60	A. King County supports a State Route 520 bridge replacement and HOV
61	program design that is most affordable and includes the following transit design
62	components for the westside:





#### Motion 13095

	MOTION 13095
63	1. An eastbound and westbound HOV direct access ramp such as included in the
64	option currently defined as the A+ hybrid;
65	2. Bus layover space, passenger facilities and transit priority in the Montlake
66	triangle and bridge area in the vicinity of Husky Stadium;
67	3. Lake Washington Boulevard ramps to the eastbound State Route 520 and
68	from westbound State Route 520;
69	4. An eastside bus station designed to accommodate buses passing each other;
70	and
71	5. Compensation to King County Metro in the form of an ongoing operating
72	subsidy for the loss of direct service to the University District with the removal of the
73	Montlake Freeway bus station.
74	B. King County supports the A+ Hybrid option because of its compliance with
75	



# Motion 13095 76 cost and transit connectivity requirements, and ability to improve overall mobility in the 77 region. 78 Motion 13095 was introduced on 11/9/2009 and passed as amended by the Metropolitan King County Council on 11/23/2009, by the following vote: Yes: 9 - Mr. Constantine, Mr. Ferguson, Ms. Hague, Ms. Lambert, Mr. von Reichbauer, Mr. Gossett, Mr. Phillips, Ms. Patterson and Mr. Dunn No: 0 Excused: 0 KING COUNTY COUNCIL KING COUNTY, WASHINGTON Dow Constantine, Chair ATTEST: Anne Noris, Clerk of the Council Attachments None

# City of Kirkland



November 18, 2009

Honorable Senator Rodney Tom, Co-chair Honorable Representative Scott White, Co-chair SR 520 Legislative Working Group 600 Stewart Street, Suite 520 Seattle, WA 98101

Dear Senator Tom and Representative White:

Thank you for the work you are doing to determine a solution for the Westside of the SR 520 Bridge Replacement project.

The City of Kirkland supports Option A as the best choice of the options that are currently under consideration. The one important reason for our endorsement is that it is the only option that appears to be within the overall SR 520 project budget. We are concerned that an overly expensive Westside project would reduce the funds available to complete the improvements that have been agreed to for the Eastside. We note that the King County Council, the King County Executive and the Eastside Transportation Partnership also support Option A.

All the options under consideration would remove the heavily used Montlake flyer stop. Therefore, it is critical that service be in place that would tie transfer points at Pacific Avenue and Montlake Boulevard with the Evergreen Point freeway stop regardless of the option that is selected. This service would mitigate the loss of transfer capability that takes place today at the Montlake flyer stop.

Once again, thank you for your hard work on this difficult issue. The prospect of a completed project is exciting and appears to be closer than ever.

Sincerely, Kirkland City Council

By James L. Lauinger, Mayor

123 Fifth Avenus: \* Kirkland, Washington 98033-6189 \* 425.587.3000 \* 11Y 425.587.3111 \* www.ci.kirkland.wa.us







November 30, 2009

The Honorable Members of the SR520 Legislative Work Group:

We are delighted to present you with a summary of the SR 520 Health Impact Assessment report for your consideration and final report. This Health Impact Assessment was required by Engrossed Substitute Senate Bill 6099. The report's goal is to assist the SR 520 Mediation Group, the Washington State Department of Transportation, and the Washington Legislature in making decisions on the SR 520 project design based upon potential health impacts. Important health issues, from chronic disease and mental well-being to climate change, are closely linked to how our cities are built, including our transportation system.

This report recommends elements that will be important in any alternative selected. These elements include increased and improved options for transit use, bicycling and walking; landscaped roadway lids and green spaces; design features that reflect the communities' resources and aesthetics; and, attention to the health-related impacts from the long construction stage. More specifically, the following recommendations have been made in the SR 520 Health Impact Assessment:

#### Transit, Bicycling and Walking

More and better transit service, combined with bicycling and walking facilities, will provide multiple health benefits by reducing greenhouse gas emissions and other pollutants and providing opportunities for more physical activity.

- Increase and improve transit service to meet increased demand, attract more riders, and reduce air pollution
- 2. Install connected walking and bicycling facilities throughout the corridor
- 3. Create a common way finding system

### Landscaped Lids and Green Spaces

Proposed landscaped freeway lids and green spaces will reconnect neighborhoods, reduce noise, and support vegetation that contributes to better air quality.

- 1. Include six landscaped freeway lids throughout the full corridor (I-5 to I-405)
- Use landscaping materials throughout the SR 520 corridor, along adjacent rails and roadways, and at transit stops
- Improve and preserve the integrity of the Washington Park Arboretum, and the ability of visitors to enjoy it and other green spaces and naturals areas
- 4. Preserve access to the waterfront for water-related activities



### November 30, 2009Design Features

A primary public annoyance with roadways is noise, which can be alleviated with available materials and good design. Art incorporated into transportation corridors can help enhance adjacent neighborhoods' visual character. Storm water management practices are an important strategy to reduce water pollution.

- 1. Reduce noise throughout the corridor
- 2. Add to the adjacent communities' visual character with art and design
- 3. Utilize innovative storm water management practices

### **Construction Period Management**

The SR 520 replacement is expected to require seven or more years to build. The construction period can produce detrimental health effects due to exhaust emissions, congestion, and longer travel times.

- 1. Reduce construction-related pollution
- 2. Increase traffic management
- 3. Provide for construction noise control

### Health Impact Assessment Project Guiding Principles

Ensure health elements are integral to the project plan

Support all recommendations even in difficult budget times for optimal health benefits

We recommend the final design should be selected based on which option can most effectively and efficiently incorporate all of the health elements into its specific design. All of these elements are integral to the project and only through incorporating these measures will the air quality and health benefits be fully realized. More specific recommendations are shown in the full report available at <a href="http://www.kingcounty.gov/healthservices/health/ehs/hia.aspx">http://www.kingcounty.gov/healthservices/health/ehs/hia.aspx</a>. A hard copy of the report is also available.

The Puget Sound region has a unique opportunity to rebuild a SR 520 corridor that helps to create healthy places to live, work and play while moving people throughout the region. We would be happy to answer any questions you have about the report and would welcome an invitation to present this report to you. We hope to be able to work you with on more transportation planning projects in the future.

Sincerely,

David Fleming, MD Director & Health Officer

Public Health - Seattle & King County

Dennis McLerran Executive Director

Puget Sound Clean Air Agency





November 13, 2009

Senator Rodney Tom Co-chair, SR 520 Legislative Workgroup 220 John A. Cherberg Building PO Box 40448 Olympia, WA 98504-0448

Representative Scott White Co-chair, SR 520 Legislative Workgroup 321 John L. O'Brien Building PO Box 40600 Olympia, WA 98504-0600

Dear Senator Tom and Representative White:

This is in regard to your concern about how the SR 520 Westside Options serve transit and light rail riders at the Montlake Multimodal Center.

Sound Transit, King County Metro, WSDOT and the University of Washington worked diligently to develop a high capacity transit plan and a Montlake Multimodal Center Plan that were responsive to each of the three alternatives being developed for the Westside Montlake interchange. Our analysis determined that none of the alternatives denied transit accessibility or the ability to make a direct connection to the Montlake Multimodal Center in the Montlake "triangle" area and the new Sound Transit light rail station. We also recognize that there are different transit markets in question: those traveling across SR 520; those utilizing SR 520 to access the University of Washington or other destinations in the vicinity; and those transit users crossing the corridor on Montlake Boulevard, whether or not they are making a transfer to a SR 520 route. All the Westside options provide access to local and regional bus service and light rail at the same location, at the Montlake Multimodal Center.

Each is a distinct market and each is affected differently under the various interchange alternatives. Additionally, transit operations are only one of many considerations in making a decision on a preferred alterative. To date we have seen developing analysis from WSDOT as the alternatives have evolved and we look forward to reviewing the final analysis once the alternatives have been fully defined and studied. While we remain committed to working with our partners and the community on transit issues, needs and concerns, Sound Transit will defer commenting on interchange preferences until the full analysis has been conducted and the draft supplemental environmental impact statement is released for comment. Once a preferred interchange design is adopted we will work with WSDOT and our

Central Puget Sound Regional Transit Authority • Union Station
401 S. Jackson St. • Seattle, WA 98104-2826 • Reception: (206) 398-5000 • FAX: (206) 398-5499 • www.soundtransit.org

#### CHAIR

Greg Nickels Seattle Mayor

#### VICE CHAIRS

Aaron Reardon Snohomish County Executive

Claudia Thomas

Lakewood Councilmember

#### BOARD MEMBERS

Julie Anderson Tacoma Deputy Mayor

Mary-Alyce Burleigh

Kirkland Councilmember

#### Fred Butler

Issaqualı Deputy Council President

#### Richard Conlin

Seattle Council President

#### Dow Constantine

King County Council Chair

Dave Enslow Sumner Mayor

#### Sumner Mayor

Paula J. Hammond, P.E. Washington State Secretary of Transportation

### John Marchione

Redmond Mayor

### Mukilteo Mayor

Pat McCarthy Pierce County Executive

### Julia Patterson

King County Councilmember

### Larry Phillips

King County Councilmember

### Paul Roberts

Everett Councilmember

### Kurt Triplett

King County Executive

#### Pete von Reichbauer

King County Councilmember

### CHIEF EXECUTIVE OFFICER

Joni Earl





partners to make sure it is optimized for transit operations to the fullest extent possible.

I look forward to obtaining more information about Option M and how it works for transit. It appears to combine transit, HOV and general purpose traffic into single lane on-and off-ramps to the tunnel under the Montlake Cut. If this is the case I would expect the WSDOT analysis to show the resulting detrimental impact to transit as operations are slowed, resulting in decreased speed and reliability.

Thank you for the opportunity to provide input on the SR 520 project.

Sincerely,

Gregory A. Walker, AICP Planning and Development Director Sound Transit

fregra walk

# **University of Washington**



### UNIVERSITY OF WASHINGTON

OFFICE OF REGIONAL RELATIONS
Theresa Doherty, Assistant Vice President

November 24, 2009

Senator Rodney Tom Representative Scott White Co-Chairs, SR 520 Legislative Workgroup

RE: University of Washington prefers Option A+

Dear Senator Tom and Representative White,

The University of Washington has been an active participate in the ongoing discussions regarding the westside design options currently under review by the SR 520 Legislative Workgroup. As recently as December of 2008 President Emmert wrote the attached letter regarding "A, K and L". This letter, along with letters from each of the other 33 mediation members, was included in a report titled "SR 520 Project Impact Plan" and was submitted to the 2009 Legislature.

While the University of Washington can and will work with any one of the westside design options chosen by the Governor and the Legislature, the University's preference is option A+. Option A+ has the least impact on our resources and assets. It is preferred by our transit partner King County Metro because it provides the best transit connectivity on the local roadways and as Metro's largest client; we want an option that works for them. Option A+ causes less environmental damage to the Washington Park Arboretum which is both a City park and a research laboratory for our faculty and students and managed jointly by the University and the City. Lastly, we are very concerned about rebuilding this critical transportation corridor before Mother Nature takes it out in a winter storm. Option A+ is at or under the budget cap for the project and according to the environmental agencies testifying at recent meetings, it is an option that could be permitted and built.

Thank you for taking the time to hear from your constituents on this critical issue.

Sincerely

Theresa Doherty Assistant Vice President for Regional Relations

225 Gerberding Hall Box 351243 Seattle, Washington 98195-1243 206/221-2603 FAX: 206/685-1201 tdoherty@u.washington.edu www.washington.edu/community/





### UNIVERSITY OF WASHINGTON

### OFFICE OF THE PRESIDENT

Mark A. Emmert, President

December 23, 2008

Governor Christine Gregoire Joint Transportation Committee

RE: SR 520 Project Impact Plan

Dear Governor Gregoire and Legislative Members of the Joint Transportation Committee:

The University of Washington is a world-class institution that is an essential asset to our community and our state. Granting over 12,000 degrees annually, we have numerous highly rated academic programs, including bioengineering, drama, microbiology, computer science and engineering, medicine, and much more. We win more research funding than any other public university in the nation, more than \$1 billion annually. Our partnerships with business and industry have spawned more than 200 startups out of the intellectual property that has flowed from our laboratories and our research. Additionally, the University is home to one of the top ten hospitals in the nation, serving all patients regardless of where they come from or their socioeconomic background.

The University is also a national leader in environmental stewardship. Through our aggressive Transportation Management Plan more than 75 percent of the campus population commutes to campus in a greener mode than driving alone. Despite a 24 percent growth in employee and student population since 1990, today's University-related peak hour traffic remains below 1990 levels. Furthermore, we have committed to reducing greenhouse gases by signing the Seattle Climate Partnership Agreement. We are a strong partner in managing the internationally renowned Washington Park Arboretum, which offers recreation and educational opportunities for citizens state-wide.

The State's investment in SR 520 is critical to the region's continued prosperity. SR 520 and its connection to Montlake Boulevard is one of the principal gateways to the campus. But we cannot allow the investment in the SR 520 infrastructure to adversely affect the investment that already exists at the University of Washington. With proper mitigation, we could accept any of the alternatives being considered so long as they:

301 Gerberding Hall Box 351230 Seattle, Washington 98195-1230 206-543-5010 FAX: 206-616-1784



Governor Christine Gregoire Joint Transportation Committee December 23, 2008 Page Two

- Allow the University to grow in the future by retaining the building capacity of our property south of Husky Stadium.
- Fund the needed transit service and facility enhancements that result from removal of the Montlake Flyer Stop.
- Maintain the campus parking supply by replacing parking lost due to construction or permanent facilities.
- Do not degrade traffic operations through the Montlake Boulevard corridor.
- Protect the University's assets, including UW Medical Center, Husky Stadium, Washington Park Arboretum, and Waterfront Activities Center.

Attached are the University's comments on the SR 520 Project Impact Plan. These reflect specific elements that we believe need to be included in the various plan options in order to mitigate the project impacts to the University. Any final plan must commit to fully funding mitigation of University concerns. Otherwise, a project meant to solve transportation problems in the region may permanently damage one of the state's greatest assets.

Sincerely yours,

Mark Emmert President, University of Washington

Enclosures



#### UNIVERSITY OF WASHINGTON COMMENTS ON THE SR 520 PROJECT IMPACT PLANS

The University of Washington has been an active participant in the SR 520 Mediation process and has considered the questions posed to all 34 members of the SR 520 Mediation Panel.

- A. Which west side interchange Option do you prefer and why?
- B. Are there changes that could be made to the other Options that would make them more acceptable?

The University has no position regarding a west side interchange option. Any of them could work if properly mitigated to address the UW's concerns. There is no question that Option A has the least impact on University of Washington property. The other two options (K & L) would require extensive mitigation to retain the UW's building capacity and parking in the area south of Husky Stadium. Our mitigation requirements are outlined in these five pages. The final page presents a matrix of our requirements for all three options.

### OPTION A REQUIREMENTS:

- Retain the SR 520 ramps to Lake Washington Boulevard. WSDOT's analysis shows that eliminating these ramps would increase congestion at the SR 520/Montlake Boulevard Interchange, but would not substantially reduce traffic through the Arboretum.
- Implement traffic calming through the Arboretum. The project should provide design treatments in the Arboretum to slow traffic and enhance mobility for non-vehicular modes.
- Construct the auxiliary westbound lane on SR 520 between the Montlake Boulevard Onramp and the Roanoke Street/I-5 Off-ramp. WSDOT's analysis shows that this auxiliary lane would dramatically improve traffic operations of Option A through the Montlake corridor. The lane would require very little additional pavement width on the Portage Bay Viaduct since much of the width would be required for the ramp transitions at each end. The operational benefits of this slight widening warrant including the auxiliary lane in Option A.
- Construct the second Montlake Bridge. The second bridge allows transit lanes to be provided
  across the Ship Canal, which would improve transit reliability to the UW.

### OPTION K AND L REQUIREMENTS

Retain future building opportunities. Construction of the new tunnel/depressed roadway south
of Husky Stadium must maintain the UW's potential development capacity of that area, which is
the largest remaining building area on campus near the Medical Center. Options to maintain
development capacity could include relief of development regulations such as increasing the
height, reducing set backs and other options. It must also include allowances for future
development over and under the tunnel/depressed roadway, and increased cost of building over
this tunnel.



- Depress and lid the Montlake Blvd/Pacific Street intersection to accommodate unencumbered, at-grade pedestrian crossings. Creating a four-leg intersection at the Montlake Boulevard/Pacific Street intersection (the new tunnel connection would be the new east leg) requires that pedestrian crossings be grade-separated. This provides the needed capacity at the intersection and improves pedestrian safety. Unlike other lids in the plan, this lid is required for the system to function and cannot be eliminated as a cost-trimming measure.
- Replace parking displaced by construction. Parking that is temporarily eliminated during the
  multi-year construction period must be replaced prior to construction. There are about 1,600
  parking spaces in the stadium area parking lots. Replacement parking could be accomplished with
  a new parking structure somewhere south of the stadium or elsewhere on the southeast portion of
  the campus, such as an underground parking facility beneath Rainer Vista, near the Medical
  Center, or along side the stadium in a tiered garage as initially shown in the stadium renovation
  drawings completed by HOK Architects.
- Do not degrade operations on Montlake Boulevard between Pacific Street and Wahkiakum Lane. The Pacific Street Extension will become the higher-volume route across the Ship Canal. The design should provide a dual-left-turn lane from southbound Montlake Boulevard to eastbound Pacific Street to optimize the capacity and reduce potential queues for this route. This may be accomplished without (or with limited) widening of Montlake Boulevard. Operations with Option K or L should be no worse that expected for the No Build condition.
- Provide direct access from Pacific Street Extension. After construction is complete, any
  vehicular parking facility located south of the stadium must have access to all directions of the
  Pacific Street Extension. If parking is located in this area during construction, temporary access,
  including the ability to unload the garage in a timely manner after events, must be retained.
- Retain pedestrian access to Husky Stadium from new parking facilities. Replacement parking facilities must retain pedestrian access during construction.
- Relocate the Waterfront Activities Center, moorage docks and Climbing Rock.
- Indemnify UW for potential structural damage to Husky Stadium and historic Canoe
   House. Excavation and dewatering in the vicinity of Husky Stadium has the potential to affect the
   foundation and structural integrity of the stadium. A plan to monitor and remedy potential settling
   and damage during construction must be developed in association with the UW.

### REQUIREMENTS THAT ARE THE SAME FOR ALL OPTIONS

- Fund improvements recommended by the High Capacity Transit (HCT) Plan. All three
  Westside interchange options propose eliminating the Montlake Flyer Stop to decrease the width of
  I-5 through the Montlake neighborhood. Replacing the function of the Montlake Flyer stop will
  require significantly increased bus service hours between the Eastside and the University District, as
  well as improvements to the Montlake Multimodal Center to handle the increase in passengers and
  transit layover.
- Implement the Rainier Vista Concept Plan by lowering Pacific Place at Rainier Vista to improve pedestrian movements and accommodate transit layover. Elimination of the



Montlake Flyer Stop on SR 520 will increase bus transit trips to the UW from the Eastside. Additional bus layover space may be needed to accommodate added bus transit trips. The UW has proposed a plan to lower Pacific Place between Pacific Street and Montlake Boulevard to provide for grade-separated pedestrian crossings as well as to increase the curb space available for transit layover This location would also be a logical transit transfer point due to its proximity to the planned Link Light Rail station.

- Minimize dust and noise impacts on the UW Medical Center during construction. WSDOT
  must develop a plan subject to UW Medical Center (UWMC) requirement to minimize dust and
  noise impacts on the UWMC. This would be similar to the requirements that UWMC imposes on
  its own construction, and were also imposed on Sound Transit construction.
- Retain emergency access to the UWMC from Pacific Street. The existing driveway to the
  hospital's emergency unit is located off Pacific Street. Access to and from both directions on
  Pacific Street must be maintained.
- Signalize driveway at Montlake Boulevard/Wahkiakum Lane. Increased capacity across the Ship Canal and increased volumes Montlake Boulevard would require that the intersection be signalized.
- Provide bicycle parking displaced by removal of the Montlake Flyer Stop. It is expected that removal of the flyer stop will increase bicycle parking in the vicinity of the Sound Transit station.
- Provide for additional event management staff during construction. Construction adjacent to Husky Stadium will create confusion for vehicular and pedestrian access. Additional event management and traffic control staff will likely be needed.



SR 520 Project - Summary of University of Washington Requirements

	Alternative				
Mitigation Element	A	K	L		
Features that Must be Included					
Retain SR 520 ramps to Lake Washington Blvd	✓				
Construct 2 <sup>nd</sup> Montlake Bridge with transit/carpool lanes	✓				
Construct Direct HOV Access Ramps to Montlake Blvd	✓				
Provide two-lane on-ramp with auxiliary lane to westbound SR 520	✓				
Improve transit service and facilities in the vicinity of the Montlake Station	✓	~	<b>✓</b>		
Retain future building opportunities on E-11/E-12 lots		✓	✓		
Depress and lid the Montlake Blvd/Pacific Street intersection to accommodate unencumbered, at-grade pedestrian crossings		~	<b>✓</b>		
Replace parking from E-11/E-12 displaced by construction		✓	✓		
Provide direct access from Pacific Street Extension to parking replaced in E-11/E-12 lots		~	<b>✓</b>		
Retain pedestrian access to Husky Stadium from new replacement parking facilities in E-11/E-12		~	<b>✓</b>		
Relocate the Waterfront Activities Center, moorage docks and Climbing Rock		<b>✓</b>			
Retain access to Waterfront Activities Center and Climbing Rock			✓		
Indemnify UW for potential structural damage to Husky Stadium due to tunnelling and/or trenching		~	<b>✓</b>		
Indemnify UW for potential structural damage to historic Canoe House		✓			
Minimize dust and noise impacts on the UW Medical Center during construction	✓	~	<b>✓</b>		
Retain emergency access to the UWMC from Pacific Street	✓	✓	✓		
Do not degrade operations on Montlake Boulevard between Pacific Street and Wahkiakum Lane	✓	~	<b>✓</b>		
Signalize driveway at Montlake Boulevard/Wahkiakum Lane (access to Montlake Parking lot)	✓	<b>✓</b>	<b>✓</b>		
Lower Pacific Place at Rainier Vista to improve pedestrian movements and accommodate transit layover	✓	~	<b>✓</b>		
Provide bicycle parking displaced by removal of the Montlake Flyer Stop	✓	<b>~</b>	<b>✓</b>		
Provide for additional event management staff during construction	✓	✓	✓		



Appendix CD Documents

# **Table of Contents**

- I. Legislative Workgroup Recommendations Report December 2009
- **II. Workgroup Operations** 
  - 1. Rules & Operating Procedures
  - 2. Workgroup Plan
  - 3. Public Outreach and Engagement Plan
  - 4. Member Roster
- III. Workgroup Meetings and Materials
  - A. Workgroup Meeting #1 July 29, 2009 11 a.m.-12:30 p.m.

Sound Transit - Union Station Ruth Fisher Board Room 401 South Jackson Street, Seattle

### **Agenda Summary**

- 1. Report on ESHB 2211 Requirements
- 2. SR 520 Program Overview
- 3. Action Items
  - Election of co-chairs
  - Workgroup operating rules
  - Westside subgroup members
  - Proposed work plan
  - Proposed outreach plan
- 4. Next Steps

### **Materials Presented**

- 1. Letter from Governor Christine Gregoire
- 2. Letter to Governor Christine Gregoire from Paula Hammond
- 3. Presentation Slides

### **Meeting Minutes**



B. Westside Subgroup #1 - September 15, 2009, 9 a.m.-12 p.m.

Seattle Center Northwest Fidalgo Room, Seattle

### **Agenda Summary**

- 1. SR 520 Independent Cost Review
- 2. Community Presentations on Westside Interchange Options
- 3. Discussion on Option Refinements
- 4. Summary of SR 520 Project Environmental Effects
- 5. Follow-up and Next Steps

### Materials Presented

- Background Materials, I-5 to Medina: Bridge Replacement and HOV Project Transportation and Design Information
- 2. Option A Community Presentation Materials
- 3. Option K Community Presentation Materials
- 4. Presentation Slides

### **Meeting Minutes**

C. Workgroup Meeting #2 - September 22, 2009, 10 a.m. -1 p.m.

Puget Sound Regional Council Board Room 1101 Western Avenue Suite 500, Seattle

### **Agenda Summary**

- 1. Report on 9/15 Westside Subgroup Meeting
- 2. Community Presentations on Westside Interchange Options
- 3. Environmental Regulatory Requirements and Westside Interchange Options
- 4. SR 520 Independent Cost Review
- 5. SR 520 Finance Plan Update
- 6. Process for Developing Recommendations
- 7. Follow-up and Next Steps

### **Materials Presented**

- 1. Option A Community Presentation Materials
- 2. Option K Community Presentation Materials
- 3. Option L Community Presentation Materials
- 4. Presentation Slides

### **Meeting Minutes**



### D. Westside Subgroup #2 - October 8, 2009, 1 p.m. – 4 p.m.

The Center for Urban Horticulture 3501 NE 41<sup>st</sup> Street, Seattle

### **Agenda Summary**

- 1. Transportation Operations for Westside Options
- 2. Community Design Update
- 3. Option K Hybrid Conceptual Design
- 4. 9/15 Subgroup Meeting Follow-up
  - Montlake Bridge Openings
  - Arboretum Overview
  - Transit Operations
- 5. City of Seattle Update
- 6. Eastside Update
- 7. Preliminary Observations and Discussion
- 8. Follow-up and Next Steps

### **Materials Presented**

- 1. Option A and L Community Presentation Materials
- 2. Option K Community Presentation Materials
- 3. Seattle City Council Update
- 4. Presentation Slides

### **Meeting Minutes**

E. Working Session #1 - October 20, 2009, 10 a.m. – 2 p.m.

Sound Transit - Union Station Ruth Fisher Board Room 401 South Jackson Street, Seattle

### **Agenda Summary**

- 1. Current Funding SR 520 Delivery Plan
- 2. Financial Phasing and Timing
- 3. Federal Reauthorization
- 4. Local Transportation Benefit District (TBD) Overview
- 5. Tolling Options
  - SR 520 Only
  - I-90 Options
- 6. Joint Transportation Committee Funding Study
- 7. Preliminary Observations and Discussion
- 8. Follow-up and Next Steps

### **Materials Presented**

- 1. Supporting Materials Taxing Authorities & Project Eligibility
- 2. Presentation Slides

### **Meeting Minutes**



### F. Working Session #2 - November 5, 2009 1 p.m. – 4 p.m.

University of Washington Waterfront Activities Center 3900 Montlake Boulevard NE, Seattle

### **Agenda Summary**

- 1. Finance Follow-up
  - Tolling Policies and Current Practices Related to I-90
  - Arboretum Ramp Tolling
  - Transportation Benefit Districts
- 2. Funding Options
  - Q&A Follow-up
  - Committed Funds/Financing Overview
  - Future Funding Scenarios
- 3. Current Options Review
- 4. University of Washington Update
- 5. Cost Overview
- 6. Independent Expert Review Panel Update
- 7. Preliminary Observations and Discussion
- 8. Follow-up and Next Steps

### **Materials Presented**

- 1. Letter to Governor Christine Gregoire from Mark Emmert; President, University of Washington
- 2. E-mail to Sen. Oemig from constituent
- 3. Presentation Slides

### **Meeting Minutes**

G. Westside Subgroup #3 - November 10, 2009 9 am-12pm

University of Washington Waterfront Activities Center 3900 Montlake Boulevard NE, Seattle

### **Agenda Summary**

- Design Elements Review of Options A, K, L, A+ and M Member Observations and Comments
  - Design
  - Operations
  - Environmental Impacts
  - Costs
- 2. Finance Follow-up
  - Funding Scenario Chart
- 3. Key Observations Overview



### **Materials Presented**

- 1. Cost Estimate Comparison Summary
- 2. Detailed Option A Cost Map
- 3. Detailed Option K Cost Map
- 4. Detailed Option L Cost Map
- 5. Detailed Option A+ Hybrid Cost Map (see <u>updated version</u> presented 11/17)
- 6. Detailed Option M Estimate Cost Map (see updated version presented 11/17)
- 7. Comparison of SR 520 Westside Options: Cost and Design
- 8. Comparison of SR 520 Westside Options: Traffic Operations
- 9. Comparison of SR 520 Westside Options: Environmental
- 10. Comparison of SR 520 Westside Options: Data Sheet
- 11. Comparisons of SR 520 Westside Options: Considerations (in development) (see updated version presented 11/17)

### **Meeting Minutes**

### H. Workgroup Meeting #3 - November 17, 2009 10am-2pm

Sound Transit - Union Station Ruth Fisher Board Room 401 South Jackson Street, Seattle

### **Agenda Summary**

- 1. Finance Plan Update
  - Funding Decision Timeline
  - Tolling Scenarios
  - Funding Sources Matrix
- 2. Transit Agency Update
- 3. Westside Subgroup Observations
  - Statute Review
- 4. Design Option Update
  - Westside Option A+ Cost Update
  - Retrofit Options
  - West Approach Profile
- 5. Design Option Recommendations
- 6. Finance Plan Recommendations
- 7. Next Steps and Public Involvement

### **Materials Presented**

- 1. Floating Bridge and Landings Critical Path Elements
- 2. SR 520 Program Funding Requirements
- 3. Tolling Scenarios Analysis
- 4. Potential Funding Scenarios
- 5. Letter from Sound Transit
- 6. SR 520 Statutory Provisions
- 7. 4-Lane Retrofit Options
- 8. West Approach Profile Options: Draft
- 9. Detailed Option A+ Hybrid Cost Map
- 10. Detailed Option A Cost Map



- 11. Detailed Option K Cost Map
- 12. Detailed Option L Cost Map
- 13. Detailed Option M Cost Map
- 14. Comparison of SR 520 Westside Options: Cost and Design
- 15. Comparison of SR 520 Westside Options: Traffic Operations
- 16. Comparison of SR 520 Westside Options: Environmental
- 17. Comparison of SR 520 Westside Options: Data Sheet
- 18. Presentation Slides

### **Meeting Minutes**

I. Workgroup Meeting #4 - December 8, 2009 10am-12pm

Sound Transit - Union Station Ruth Fisher Board Room 401 South Jackson Street, Seattle

### **Agenda Summary**

- 1. Overview of Public Comments on Draft Recommendations
- 2. Agreement on Design and Finance Plan Recommendations
- 3. Review Draft Workgroup Report

### **Materials Presented**

- 1. Draft Recommendations Report
- 2. Public Comment Summary
- 3. Minority Statement
- 4. Presentation Slides

### **Meeting Minutes**

- IV. Other Meetings and Public Outreach
- A. SR 520 Rep. Deborah Eddy Community Forum October 6, 2009 7pm
   Bellevue City Hall
   450 110<sup>th</sup> Avenue NE, Bellevue

### **Materials Presented**

- 1. Presentation Slides
- B. Seattle City Council Committee of the Whole November 24, 2009 9:30am
   Seattle City Hall
   600 Fourth Avenue, Seattle

### **Agenda Summary**

- 1. Chair's Report
- 2. Briefing on the Washington State SR 520 Legislative Workgroup Preliminary Recommendations
- 3. Public Comment



### **Materials Presented**

1. Presentation Slides

### **Meeting Minutes**

C. Legislative Workgroup Town Hall Public Meeting - November 24, 2009 6-8pm Center for Urban Horticulture 3501 NE 41<sup>st</sup> Street, Seattle

### **Agenda Summary**

- 1. Welcome and Opening Remarks
- 2. Presentation on Legislative Workgroup's Draft Recommendations
- 3. Public Comment
- 4. Closing Remarks

### **Materials Presented**

1. Presentation Slides

### **Meeting Minutes**

### D. Public Feedback Period

- 1. Letters/e-mails received
- 2. Verbatim comments

### V. Additional Resources

- 1. SR 520 Floating Bridge Strengthening Discussion (Dec. 18, 2007 mediation)
- 2. SR 520 Approach Bridges Retrofit Discussion (Dec. 18, 2007 mediation)
- 3. Proposal K Tunnels at East Montlake and the Arboretum Conceptual Design and Cost Estimate, Part I Report
- Proposal K Tunnels at East Montlake and the Arboretum Conceptual Design and Cost Estimate,
   Part II Figures
- 5. SR 520 Health Impact Assessment
- 6. Tolling Implementation Committee Final Report
- 7. SR 520 Medina to SR 202: Eastside Transit and HOV Project TIGER Discretionary Grants Program Application
- 8. Independent Cost Review Panel Report

