

Regional Mobility Grant

Public Transportation Division

1st Quarter 2013 REPORT



Regional Mobility Grant



Contact:

Washington State Department of Transportation Public Transportation Division Regional Mobility Grant Program Mark Eldridge, Manager 310 Maple Park Avenue, PO BOX 47387 Olympia, WA 98504-7387 (360) 705-7273 eldridm@wsdot.wa.gov

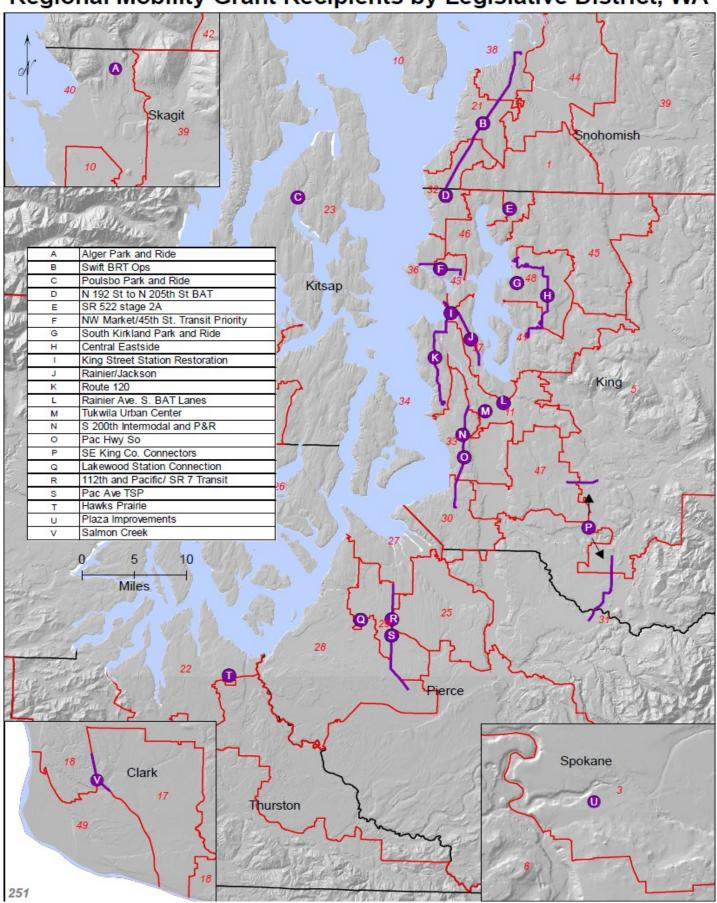
Americans with Disabilities Act (ADA) Information

Materials can be made available in an alternate format by emailing the WSDOT Diversity/ADA Compliance Team at wsdotada@wsdot.wa.gov or by calling toll free, 855-362-4ADA (4232). Persons who are deaf or hard of hearing may make a request by calling the Washington State Relay at 711.

Title VI Notice to Public

It is the Washington State Department of Transportation's (WSDOT) policy to assure that no person shall, on the grounds of race, color, national origin or sex, as provided by Title VI of the Civil Rights Act of 1964, be excluded from participation in, be denied the benefits of, or be otherwise discriminated against under any of its federally funded programs and activities. Any person, who believes his /her Title VI protection has been violated, may file a complaint with WSDOT's Office of Equal Opportunity (OEO). For Title VI complaint forms and advice, please contact OEO's Title VI Coordinator at (360) 705-7082 or (509) 324-6018.

2011-2013 Biennium Projects, 2013-2015 project will be in the next report Regional Mobility Grant Recipients by Legislative District, WA



Regional Mobility Grant

Program Goals

The Regional Mobility Grant program delivers transit mobility projects that are cost-effective, reduce travel delay for people and goods, improve connectivity between counties and regional population centers, and are consistent with local and regional transportation and land use plans. Capital construction, equipment acquisition and operating projects are eligible. Projects are competitively evaluated and a ranked list is submitted to the Legislature for appropriation. The program is funded through the Multimodal Transportation Account.

Regional Mobility supports Moving Washington

Operate Efficiently – The grant funds projects that maximize the efficient use of existing highway infrastructure by reducing vehicle trips and vehicle miles traveled. These projects improve transit reliability, and reduce operating costs. The grant funds a variety of project types including, traffic signal synchronization, transit signal prioritization, transit queue jumps, and the purchase of energy efficient buses.

Manage Demand – The grant funds projects that provide higher occupancy modes of transportation through new or extended transit routes or increased service frequency.

Add Capacity Strategically – The grant funds projects that add highway capacity by reducing congestion. The grant funds capital construction projects such as business and transit lanes, Bus Rapid Transit (BRT), HOV lanes, transit centers, new or expanded park and ride lots, and new or increased transit service.

The program provides a mechanism for the state to work with local governments to develop and implement solutions that benefit the entire transportation system.



Greenhouse gas reduction plan, Washington state

The Regional Mobility Grant program helps the state reach its goals of reducing greenhouse gases (GHG) and vehicle miles traveled (VMT) with every new project funded by the Legislature. All projects funded by this grant reduce GHG and VMT. Completed projects and those still under construction will reduce an estimated 260 million VMT and 111 metric tons of CO2 annually.

Program news

- The construction season has started and all grantees are advancing their projects.
- Site visits will verify projects are making progress, and provide technical assistance.
- Completed projects are under review for compliance with the scope of work.
- The 2013-2015 Call for New Projects is complete and was forwarded the Legislature.
- 2013-2015 projects will be highlighted and itemized in the next quarterly report.

Summary of benefits from the 38 completed projects from 2006 through March 31, 2013

Each project has performance measures, but not all projects are represented in each of the performance measures listed below.

Project results

- 15 park and ride lots constructed or expanded.
- More than 5,000 new park and ride parking stalls built.
- Six new or expanded transit centers.
- Eight HOV, business-access, and transit-lane projects.
- 11 equipment and/or expanded transit service.
- Five Transit Signal Prioritization (TSP) projects.
- 1.2 miles of railroad track.
- 42 new buses purchased.

Performance measures

- An estimated annual reduction of 211.7 million miles of vehicle miles traveled.
- An estimated annual reduction of 10.26 million vehicle trips.
- An estimated annual reduction of 92.6 metric tons of CO2.
- Four projects saving an estimated 1.2 million hours annually in travel delays.

Projected benefits from the 19 in-process projects

Project types

- Four park and ride lots under construction or expanded with 1,200 new parking stalls.
- Seven HOV, business-access and transit-lane projects.
- Six new or expanded transit centers.
- Two new or extended bus routes.
- Five projects improving speed and reliability through transit signal prioritization.

Performance Measures

- An estimated annual reduction of 42.3 million miles of vehicle miles traveled.
- An estimated annual reduction of 3.6 million vehicle trips.
- An estimated annual reduction of 18.5 metric tons of CO2.
- One project saving an estimated 34,300 hours in travel delays annually.

Projects by biennium

In 2006, the Washington State Legislature adopted a list of 14 projects.

- 13 projects are complete.
- One project was cancelled.

In 2007, the Legislature adopted a list of 16 new projects.

- 12 projects are complete.
- One project under construction. (GCA 6114) In-progress projects are listed on page 4
- Three projects were cancelled.

In 2009, the Legislature adopted a list of 14 new projects.

- 11 projects are complete. (GCA 6121, 6122, 6123, 6124, 6125, 6126, 6127, 6128, 6129, 6130, 6131)
- Two projects are providing new service. (GCA 6119, 6120)
- One project was cancelled.

In 2010, the Legislature appropriated \$10,596,768 to fund the following contingency list projects (ESSB 6381SL).

- City of Seattle, Rainier /Jackson Transit Priority Corridor Improvements underway. (GCA 6507)
- City of Bothell, SR 522 West City Limits to NE 180th Stage 2A underway. (GCA 6509)
- Sound Transit, Sound Transit Express Bus Expansion complete. (GCA 6508)

Projects funded with existing program resources and new appropriations.

- King County Metro, Southeast King County Connectors project underway. (GCA 6395/6)
- King County Metro, Route 120 project in-process. (GCA 6648)

In 2011, the Legislature adopted a list of 11 new projects. One project was funded from the contingency list.

- One project is complete. (GCA 6762)
- 11 projects are underway. (GCA 6755, 6756, 6757, 6758, 6759, 6760, 6761, 6763, 6764, 6765, 6877)



Completed projects for the period 2006 through March 31, 2013

· .	Land Annual	04-4: 5 : :	TatalBook
Biennium	Lead Agency Project Title	State Funded	Total Project
Cycle	Ben Franklin Transit (GCA 4936)	Amount	Cost
05-07	Columbia Park Trail Park and Ride Lot Expansion	\$300,000	\$942,936
05-07	City of Federal Way (GCA 4928) Pac Hwy So HOV Lanes Phase III, South 284th St. to Dash Point Rd	\$1,214,000	\$18,757,000
	City of Lakewood (GCA 4929)	40.700.000	***
05-07	Lakewood Commuter Rail Station	\$2,700,000	\$42,360,000
05-07	City of West Richland (GCA 4930)	\$134,100	\$164,000
	West Richland Transit Center Park and Ride Expansion Clark County and C-Tran (GCA 4931)		
05-07	99th Street Park and Ride Implementation	\$600,000	\$13,200,000
05-07	Community Transit (GCA 4944) I-5 Commuter Bus Expansion Project	\$2,912,000	\$4,160,000
05.07	Community Transit (GCA 4932)	#4.740.000	£47.500.000
05-07	Mountlake Terrace I-5 Commuter Parking (I-5 at 236th Street SW)	\$1,740,262	\$17,529,000
05-07	King County Metro (GCA 4939)	\$750,000	\$3.457.000
05-07	SeaTac Connector (Operations phase) The construction phase was canceled, so these numbers reflect the change in scope	\$750,000	\$3,457,000
05-07	Intercity Transit (GCA 6106)	\$1,259,360	£2.490.200
03-07	Martin Way Park and Ride Lot Renovation and Expansion	\$1,239,300	\$2,480,200
05-07	Skagit Transit / Island Transit (GCA T4940AA & T4940AB) Everett Connector Service - Phase I and the purchase of 2 buses	\$1,970,000	\$2,740,000
05.05	Skamania County (GCA 4938)	****	* 405 000
05-07	Salmon Falls Park and Ride	\$297,500	\$425,000
05-07	King County Metro (GCA 6109)	\$2,000,000	\$4,242,990
	North I-405 Transit Access Project - Brickyard Park and Ride King County Metro (GCA 6107)		
05-07	Seattle North CBD Transit Access Improvements, Stewart St/Olive Way &	\$1,800,000	\$2,120,000
	Virginia/Fairview Corridors		
07-09	Community Transit (GCA 5257) Swift Bus Rapid Transit (BRT) Transit Stations	\$2,383,001	\$27,644,189
07.00	C-Tran (GCA 5402)	# 500,000	#750 000
07-09	I-5 Commuter Service Augmentation	\$590,000	\$759,000
07-09	Link Transit (GCA 5262) North Wenatchee Park and Ride	\$752,400	\$836,000
07-09	City of Kenmore (GCA 5260)	\$1,800,000	\$23,112,168
	SR 522 Multi-Modal Corridor Project - Phase II Skagit Transit / Island Transit (GCA T4940aa & T4940ab)	, , , ,	, , , , , , , ,
07-09	Commuter Express Connector Service to Everett Station Phase II	\$1,440,000	\$1,600,000
07-09	Kitsap Transit (GCA 6115)	\$2,400,000	\$6,936,865
07-00	Harper Park and Ride Sound Transit (GCA 6110)	Ψ2,400,000	Ψ0,000,000
07-09	Construct Mountlake Terrace Freeway Station	\$5,000,000	\$30,545,000
07-09	Everett Transit (GCA 6116)	\$1,989,823	\$2,235,756
07-09	Swift Bus Rapid Transit - Northern Terminal at Everett Station	ψ1,909,023	Ψ2,233,730
07-09	City of Shoreline (GCA 6113) Aurora BAT 165-185	\$2,500,000	\$42,804,000
07-09	Sound Transit (GCA 6112)	\$3,700,000	\$4,200,000
	Expand Commuter Rail Parking Tacoma-Seattle Corridor City of Seattle (GCA 6118) Pike	******	40.070.000
07-09	Pine / Westlake Hub Regional Transit Corridor Improvements	\$3,230,000	\$3,650,000
07-09	Skagit Transit (GCA 6117) Chuckanut Park and Ride	\$2,000,000	\$5,200,000
	Sound Transit (GCA 6508)		
09-11	Sound Transit Express Bus Expansion - Snohomish to King County	\$4,496,768	\$8,348,109
	Service Improvement Skagit Transit (GCA 6126)		
09-11	South Mount Vernon Park and Ride	\$750,000	\$5,253,000
09-11	Community Transit (GCA 6121)	\$2,880,000	\$19,204,000
	Double Decker Buses C-Tran (GCA 6128)		
09-11	I-5 Express Commuter Service Augmentation (continuation)	\$578,496	\$784,996
09-11	Island Transit (GCA 6131)	\$1,624,000	\$2,030,000
00.44	The Everett Connector Clark County (GCA 6124)	¢2 400 000	#0.700.000
09-11	Salmon Creek Interchange Park-and-Ride and Traffic Signal Coordination	\$3,400,000	\$8,700,000

Completed projects continued

	Completed Projects Combined Biennia Total	\$82,452,252	\$513,896,554
11-13	SDOT (GCA 6762) NW Market/45th St. Transit Priority	\$4,000,000	\$8,870,600
09-11	Intercity Transit (GCA 6125) Hawks Prairie Park and Ride Lot	\$3,526,892	\$8,207,095
09-11	City of Shoreline (GCA 6123) Aurora BAT 185-192	\$1,000,000	\$9,221,000
09-11	Sound Transit (GCA 6122) Lakewood-Tacoma Commuter Rail (D to M Street Track and Signal)	\$8,000,000	\$151,000,000
09-11	Everett Transit (GCA 6129) Evergreen Swift Stations and TSP	\$3,630,000	\$4,537,000
09-11	Pierce Transit (GCA 6127) Pacific Avenue Corridor Transit Signal Priority (TSP)	\$1,803,650	\$4,359,650
09-11	City of Federal Way (GCA 6130) Pacific Highway South HOV Lanes Phase IV (South 312th Street to Dash Point Road)	\$1,300,000	\$21,280,000

In-process projects as of March 31, 2013

Biennium Cycle	Agency Project Title	Total State funded Amount	Total Spent	Remaining State Funds
07-09	King County Metro (GCA 6114) Pacific Highway South Transit Speed and Reliability Improvements	\$2,300,000	\$2,166,472	\$133,528
09-11	City of Seattle (GCA 6507) Rainier/Jackson Transit Priority Corridor Improvements Service Improvement	\$4,000,000	\$2,823,299	\$1,176,701
09-11	City of Bothell (GCA 6509) SR 522 West City Limits to NE 180th Stage 2 A	\$2,100,000	\$971,449	\$1,128,551
09-11	King County Metro (GCA 6648) Route 120 Transit Enhancements	\$2,233,000	\$669,551	\$1,563,449
09-11	King County Metro GCA 6395 and 6396) Southeast King County connector Service Improvement	\$5,024,560	\$2,634,455	\$2,390,105
09-11	Community Transit (GCA 6119) Providing service Swify Bus Rapid Transit Operations	\$5,000,000	\$5,000,000	\$0
09-11	King County Metro (GCA 6120) Providing service Central Eastside Transit Service Improvements	\$3,913,187	\$2,979,089	\$934,098
11-13	City of Lakewood (GCA 6755) Lakewood Station Connection	\$3,000,000	\$2,090,873	\$909,127
11-13	City of Renton (GCA 6756) Rainier Ave. S. Bus Access Transit Lanes	\$1,500,000	\$1,100,045	\$399,955
11-13	City of Shoreline (GCA6757) N 192nd St to N 205th St BAT Lanes	\$5,507,839	\$3,945,835	\$1,562,004
11-13	City of Tukwila (GCA 6758) Tukwila Urban Center	\$3,900,000	\$64,011	\$3,835,989
11-13	King County Metro (GCA 6759) South Kirkland Rark and Ride	\$485,000	\$49,627	\$435,373
11-13	Kitsap Transit (GCA 6760) Poulsbo SR 305/3 Park and Ride	\$1,900,000	\$29,582	\$1,870,418
11-13	Pierce Transit (GCA 6761) 112th and Pacific/SR 7 Transit Access Improvements	\$700,883	\$33,901	\$666,982
11-13	Seattle DOT (GCA 6763) King Street Station Restoration Project	\$1,250,000	\$489,058	\$760,942
11-13	Sound Transit (GCA 6764) S 200th Intermodal Station and park and ride	\$3,600,000	\$3,600,000	\$0
11-13	Spokane Transit (GCA 6765) Plaza Improvements - Wall Street Reconfiguration	\$1,352,000	\$502,852	\$849,148
11-13	Skagit Transit (GCA 6877) Alger Park and ride	\$1,198,350	\$171,087	\$1,027,263
	Totals	\$48,964,819	\$29,321,187	\$19,643,632

Regional Mobility 2011-2013 Budget

Fund Balance	\$663,303
Less In-progress and New Project Obligated Costs for the 2011-2013 Biennium	-\$48,278,697
Total Funding for the 2009-2011 Biennium	\$48,942,000
Appropriated funds for new 2011-2013 Biennium Projects	\$40,000,000
Reappropriated funds for In-Progress 2007-2011 Biennium Projects	\$8,942,000

Cancelled Projects

Biennium Cycle	Lead Agency Project Title	
05-07	King County Metro (GCA 4946) Sea-Tac Airport Connector Service (Construction phase)	
05-07	Pierce Transit Peninsula Park and Ride Project Phase I	
07-09	City of Renton / City of Tukwila Tukwila Station	
07-09	Pierce Transit Peninsula Park and Ride Project Phase II Median In-line Transit Station	
07-09	Spokane Transit Mission and Greene Community Transit Center	
09-11	Pierce Transit SR-7 Pacific Avenue Express Service	



SKAGIT TRANSIT, ALGER PARK AND RIDE

Α

Legislative District: 40

Project Description: The project will consist of a minimum of 45 parking stalls, asphalt parking lot with lighting and security cameras. Skagit Transit prioritized public safety when choosing the preferred design layouts of the facility, adding a sense of security in the use of the rural park and ride. GCA 6877

COMMUNITY TRANSIT, SWIFT BUS OPERATIONS

В

Legislative Districts: 21, 32, 38

Project Description: Grant funds are being used to operate Swift Bus Rapid Transit service on a 16.7 mile route on SR 99 connecting Everett Station and Aurora Village Transit Center. Swift complements existing route #101 service with a minimum of 196 additional daily round trips on weekdays and a minimum of 110 additional daily round trips on weekends (Saturdays only after June 13, 2010). GCA 6119

KITSAP TRANSIT, POULSBO PARK AND RIDE

C

Legislative District: 23

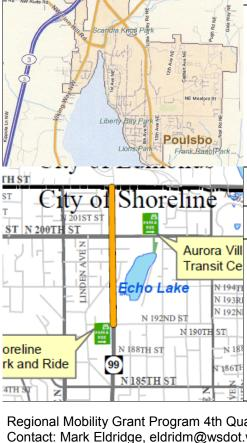
Project Description: Kitsap Transit is developing a medium-sized park and ride in Poulsbo, Kitsap County, near the intersection of SR3 and SR305 to serve the northern termini of the SR305 corridor, the Bainbridge ferry terminal and the Olhava Master Plan Development with Olympic College campus and south Viking Way redevelopment zone. GCA 6760

CITY OF SHORELINE, N. 192ND TO N. 205TH STREET BAT

D

Legislative District: 32

Project Description: This project includes business access and transit lanes, synchronized traffic signals, bus shelters, and lighting. The project creates 4 north-south general purpose travel lanes and 2 BAT lanes increasing the safety and mobility of the corridor. These improvements will reduce accidents, increase transit use, and reduce signal delay. This project supports King County Metro's Rapid Ride E Line, on Aurora Shoreline and downtown Seattle and links to Swift BRT. GCA 6757





CITY OF BOTHELL, SR 522 STAGE 2A

Legislative District: 1

Project Description: The Stage 2A project extends the transit lane in the westbound direction from 96th Avenue NE, widens the through lanes and adds a raised median. The transit lane extension allows buses to bypass the queues in the general purpose lanes from the 96th Avenue NE signal and transitions transit traffic smoothly into the general purpose lanes. This project will reduce transit travel times and, leverages the corridor investments made in Kenmore for transit.



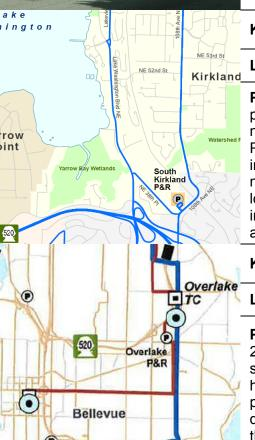
SDOT, NW MARKET/45TH ST. TRANSIT PRIORITY

F

E

Legislative District: 43

Project Description: Construct bus priority treatments to include: Bus lane and queue jumps, rechanneled intersection, upgraded signal controllers, signal phasing, sidewalk extensions (bus bulbs), waiting space, bike racks, lighting, shelters, trash cans, install fiber optic intelligent transportation system infrastructure, add transit service hours to routes 44, 48, 70, and includes a marketing campaign. GCA 6762



KING CO. METRO, S. KIRKLAND PARK AND RIDE

G

Legislative District: 48

Project Description: The transit center and park and ride is the focal point for new travel options across the 520 bridge. Current transit connections at the site are inadequate for the increased demand from the Park and Ride and the neighborhood. Local transit providers intend to increase service through the site including increased frequency and new destinations. Increased transit service will also require additional loading and layover zones. Adding 250 parking stalls and housing can increase ridership on the corridor by almost 10% during the am peak at very low public cost. GCA 6759

KING CO. METRO, CENTRAL EASTSIDE

Н

Legislative Districts 41, 48

Project Description: Grant funds add 32 one-way trips to the Route 245 (Factoria, Crossroads, east Bellevue, Overlake and east Kirkland) schedule, increasing frequencies from two to at least four trips per hour during portions of the peak and mid-day travel periods, and supports incentives for Route 245, connecting routes and related trip reduction programs and services, started in September 2009 and goes through June 30, 2013. GCA 6120



SDOT, KING STREET STATION RESTORATION

Legislative District: 37

Project Description: This project ties together a larger station restoration that will attract new riders to intercity rail. It adds new, direct access to station ticketing, waiting and boarding areas. The elevator access point is critical for customers with disabilities. This project reconnects a second floor entrance with the first floor ticketing and boarding areas. The project also activates the north face of the station, closely tying the station to other transit modes. GCA 6763



CITY OF SEATTLE, RAINIER/JACKSON

J

ı

Legislative District: 37

Project Description: This project:

- Adds queue jumps at key intersections to allow buses a head start when the light turns green
- Builds sidewalk extension (bus bulbs)
- Augments the improvements on Rainier Ave, and installs new traffic signals to improve the pedestrian environment.

GCA 6705

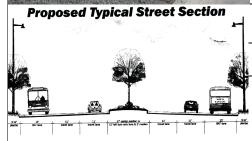


KING CO. METRO, ROUTE 120

K

Legislative Districts: 11, 34, 37, 43

Project Description: Route 120 Transit Enhancement for Delridge Way/Ambaum Blvd Corridor comprises of a series of capital improvements along the corridor. This project improves the speed and reliability along Route 120, a core route connecting Burien via Ambaum Boulevard, White Center, Delridge Way, and Downtown Seattle via the West Seattle Bridge and SR 99. GCA 6648



roposed Rainier Avenue Improvements

Colored Comerte

Memory of Black River
Expressed Sooring and River
Expressed Treats
Gateway Paties All
Four Corners

Atlan of Rainler Ave. S and S 3rd Street

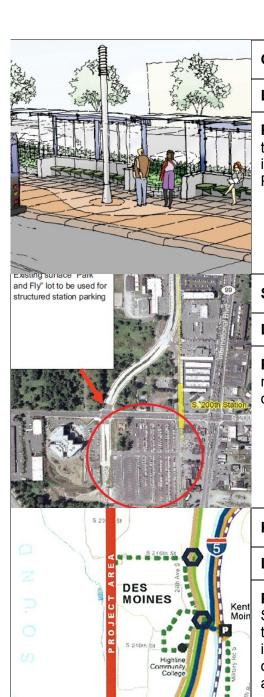
way **ment**: me

CITY OF RENTON, RAINIER AVE. S. BAT LANES

L

Legislative District: 11

Project Description: The project installs business access and transit lanes, which improves transit mobility, reliability and service. Wider sidewalks, ADA ramps, illumination, bus shelters, consolidating driveways. Overall traffic flow and safety improves through access management and traffic signal upgrades and coordination, reducing accidents. The project improves access and mobility between Renton and connections to regional transportation facilities of I-405, SR 167, SR 900, SR 515, and the Tukwila Sounder Station. GCA 6756



CITY OF TUKWILA, TUKWILA URBAN CENTER

M

Legislative District: 11

Project Description: The Tukwila Transit Center project eliminates transit inefficiencies, safety problems and expand and replace the existing, inadequate transit stops located at the intersection of Andover Park West and Baker Boulevard.

SOUND TRANSIT, S. 200TH INTERMODAL STATION

Ν

Legislative District: 33

Project Description: This project builds the new S 200th Street Intermodal Station and 700- to 1,100-stall Park & Ride facilities in the City of SeaTac. GCA 6764

KING CO. METRO, PACIFIC HIGHWAY SOUTH

0

Legislative Districts: 30, 33

Project Description: Grant funds are being used on Pacific Highway South from S. 154th Street to South 316th Street to design and install transit signal priority systems, including signal equipment at signalized intersections, WiFi and fiber communication for the length of the corridor, ITS cabinets, replacement signal controllers and system testing and acceptance. GCA 6114

KING CO. METRO, SOUTHEAST CONNECTORS

Р

Legislative Districts: 5, 31, 47

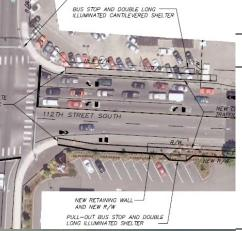
- Project Description:
- Install pullout and landing pad at one new and one existing stop
- Extend pullout and add landing pad at two new bus stops
- Install a landing pad only at one new and two existing bus stops
- Install a landing pad with shelter footing at one bus stop
- Increase Metro Route 164 service frequency to every 30 minutes
- Extend Metro Route 168 east from Covington to Maple Valley and increase service frequency to every 30 minutes GCA 6395/6



CITY OF LAKEWOOD, STATION CONNECTION

Legislative District: 29

Project Description: Improves access to transit through local bus feeder service, bicycle facilities and better pedestrian access necessary for a high-capacity transit system to transport people reliably, rapidly, and efficiently. GCA 6755



PIERCE TRANSIT, 112TH AND PACIFIC TRANSIT IMP.

R

Q

Legislative District: 29

Project Description: This project builds new transit stops with pedestrian access for east and westbound travelers on 112th St. and a northbound stop with a queue jump on Pacific/SR7 for northbound transit service. By providing the passenger transfer facilities at this intersection, PT can implement frequent, direct service via a new trunk Route 4 along 112th Street that avoids the 20-minute diversion south to the Parkland Transit Center. GCA 6761



PIERCE TRANSIT, PACIFIC AVE. TSP

S

Legislative Districts: 2, 29

Project Description: Grant funds are being used to upgrade a minimum of 44 signal controllers and install associated transit signal priority equipment, signs, fiber optic cable, striping and channelization improvements on 17 miles of the Pacific Avenue/SR 7 corridor. GCA 6127



INTERCITY TRANSIT, HAWKS PRAIRIE PARK AND RIDE

Т

Legislative District: 20

Project Description: Grant funds are being used to design and construct a park and ride with a minimum of 300 parking stalls, at least 3 bus bays, lighting, security, signs and passenger amenities near the Marvin Road/I-5 interchange. GCA 6125



SPOKANE TRANSIT, PLAZA IMPROVEMENTS

U

Legislative District: 3

Project Description: Grant funds are being used to improve the STA Plaza facility, and the conversion of Wall Street to a two-way street. These changes will facilitate service improvement by connecting transit users in the region. GCA 6765



CLARK COUNTY, SALMON CREEK PARK AND RIDE

V

Legislative District 18

Project Description: Grant funds are being used to design, acquire land, and construct a park and ride near NE 10th Avenue at NE 139th Street near I-5 and I-205 in Clark County. The project includes a minimum of 470 parking stalls, at least 3 bus bays, street access to the park and ride, sidewalks, landscaping, traffic signal optimization and transit priority system, and a bus-only entrance lane. GCA 6124

